

WELCOME TO AUSTRALIA'S CORAL COAST

A place where coastal wonders meet ancient landscapes and the open road beckons you to adventure. Where gentle marine giants (whale sharks, humpback whales and manta rays) invite you to cruise alongside them in their underwater paradise. Where pristine islands, spectacular rock formations and arid outback landscapes create a kaleidoscope of colour like nowhere else on earth. Wander ancient tracks to relive thousands of years of aboriginal history through the eyes and culture of our traditional owners. Feel the sand beneath your toes on endless white beaches and lose yourself amidst ancient gorges, dazzling carpets of colourful wildflowers and untouched coral reefs teeming with marine life.

Stretching along 1,100km of breathtaking coastline from Cervantes, two hours north of Perth, to the World Heritage-listed Ningaloo Reef, you'll find some of the best known and most loved attractions in Australia. From the Pinnacles, a bubble-gum Pink Lake, Kalbarri National Park and Shark Bay World Heritage Area to Monkey Mia and the mesmerising Ningaloo Reef. Australia's Coral Coast is a boundless marine wonderland with open skies and otherworldly landscapes tied together by the Coral Coast Highway — one of the greatest road trips on earth.



DISCOVER

- Australia's Coral Coast map
- 6 Top 11 things to do
- 8 Station stavs
- 10 Hikes and trails
- A taste of the Coral Coast 12
- 14 Stargazing
- 15 Indigenous experiences
- 16 Travelling with your dog
- 17 **Events calendar**
- 18 Nature's calendar
- 19 **Travel the Coral Coast Highway**
- 61 How to prepare for the ultimate holiday

22 Indian Ocean Drive

> Cervantes, Jurien Bay, Green Head, Leeman, Dongara, Port Denison & itineraries

Wildflower Country

Dandaragan, Badgingarra, Eneabba, Coorow, Carnamah, Three Springs, Mingenew, Mullewa & itinerary

Geraldton and Surrounds

Geraldton, Abrolhos Islands, Greenough, Chapman Valley & itineraries

Kalbarri and Surrounds

Northampton, Kalbarri, Kalbarri National Park, Horrocks, Port Gregory & itineraries

Shark Bay

Shark Bay World Heritage Area, Denham, Francois Peron National Park, Monkey Mia, Dirk Hartog Island National Park & itinerary

Ningaloo Region 70

Carnarvon, Ningaloo Coast World Heritage Area, Coral Bay, Exmouth, Cape Range National Park & itineraries



Published by Vanguard Publishing Printed by Vanguard Print Distributed by Vanguard Distribution

Editorial enquiries:

editor@vanguardpublishing.com.au

Advertising enquiries: natalie@vanguardpublishing.com.au

Designer: Karen Morton

Vanguard Media Group 26 John Street, Northbridge WA 6003 Ph: 08 6323 1389

ACKNOWLEDGEMENT OF COUNTRY

Australia's Coral Coast acknowledges the First Nations' people throughout the region and their continuing connection to the land, waters and culture. We pay our respect to all Aboriginal peoples; Elders past, present and emerging.

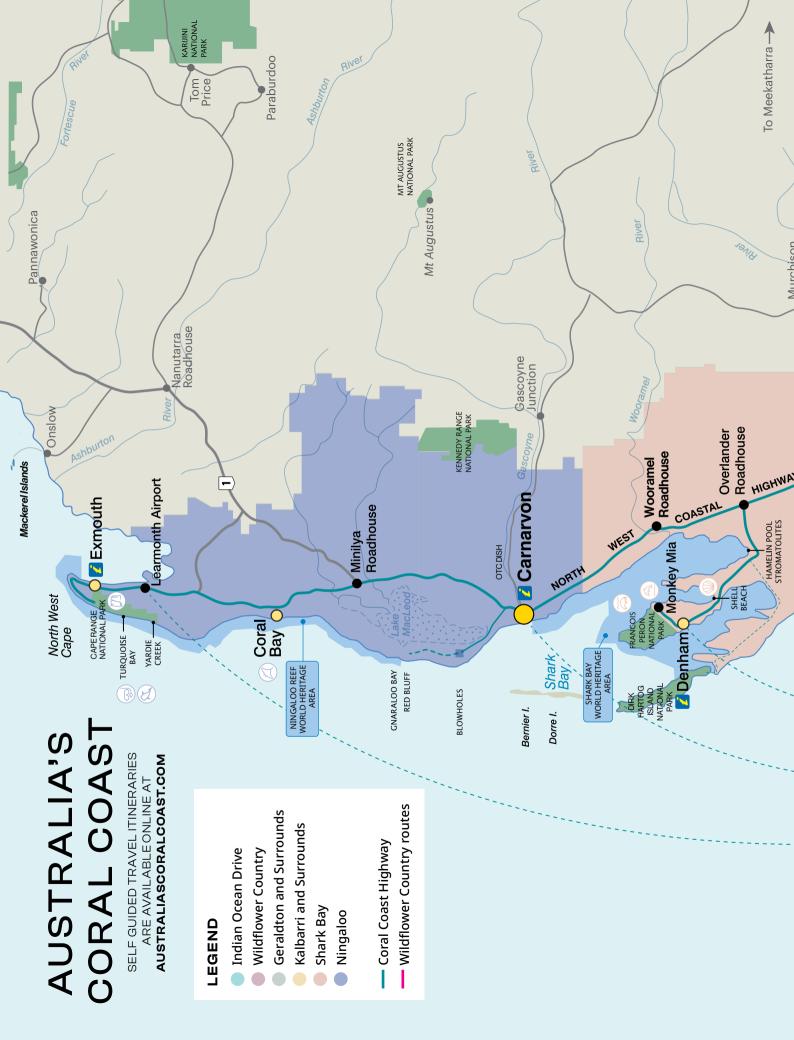
QUALITY TOURISM ACCREDITED BUSINESS

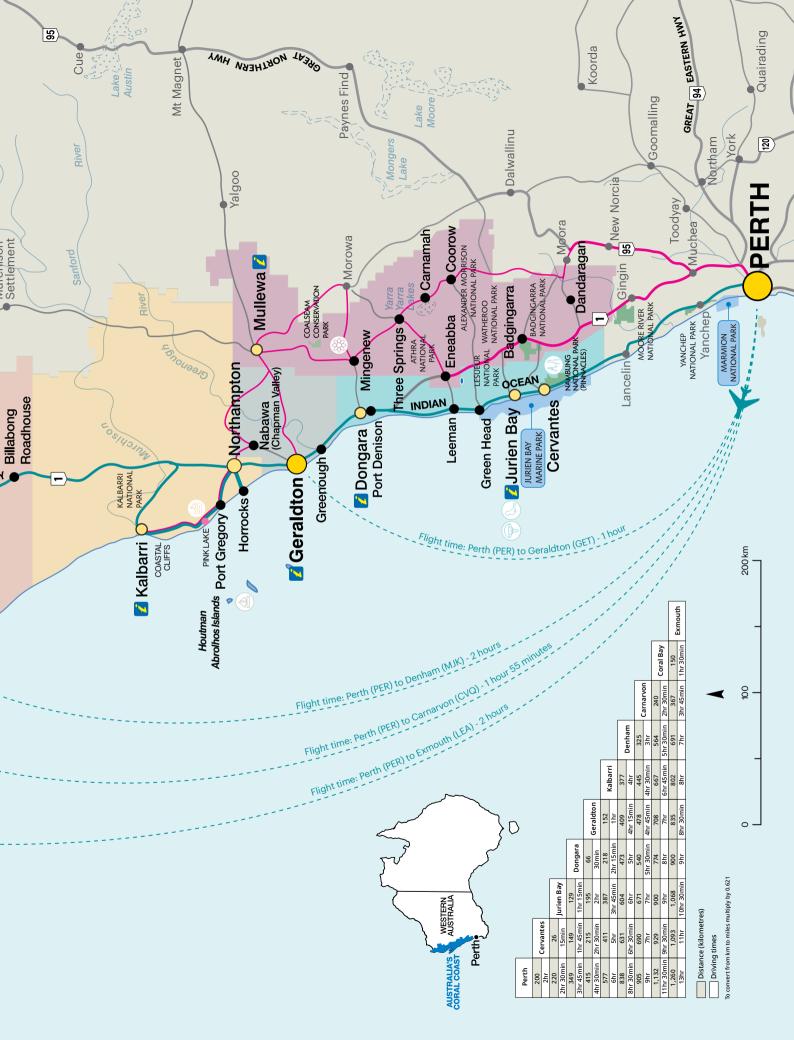
This symbol indicates that a tourism business has met nationallyendorsed industry standards and is committed to providing quality products and services. When you book with a Quality Tourism Accredited Business, you'll be supporting genuine tourism businesses and local communities.



Disclaimer: The information contained in this holiday planner has been provided as a guide only. Although every effort has been made to ensure the accuracy of the information contained in this publication, Australia's Coral Coast does not take responsibility for any injury, irregularity, loss or damage arising from the provision of any services, or failure to deliver such services. Australia's Coral Coast does not endorse or provide warranty either express or implied, as to the conduct or practice of the advertisers in this publication. Australia's Coral Coast does not accept responsibility for changes or withdrawal of prices, details or services, which are subject to change. The map featured is not comprehensive and is for illustration purposes only.

vanguardmediagroup.com.au





TOP11 THINGS TO DO

Swim with the Big 3 at Ningaloo whale sharks, humpback whales and manta rays

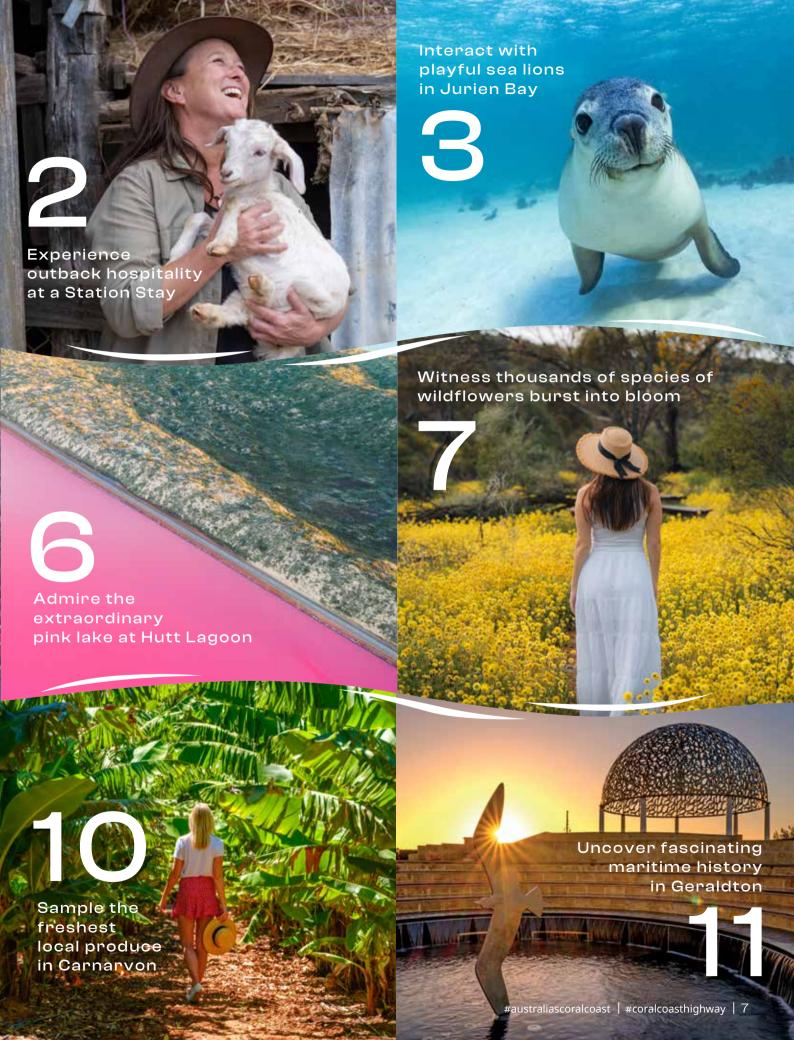
Experience breathtaking views from the Kalbarri National Park Skywalk

Immerse yourself in grounding Indigenous experiences

Wander through the otherworldly Pinnacles

Adventure through Francois Peron National Park and Dirk Hartog Island in a 4WD

9



STATION STAYS





Looking out from a cosy station homestead, you might see the sun rising over the Indian Ocean from one direction and the slow movement of a wandering herd of cattle from the other. The juxtaposition of azure ocean and dusty fields is surreal, but the stations of the Coral Coast are like no other, many situated in proximity to shorelines that intrinsically connect ocean and farming country.

And what better way to experience this special part of Australia than a stay at one of the working stations in the area.

A drawcard for many of these stays is their remoteness and the connection you feel to the land. Murchison House Station is one of the oldest pastoral stations in Western Australia, and guests can opt to stay in the homestead campground, which offers access to some basic amenities, or bush camping sites which offer a unique opportunity to enjoy the spoils of the local bushland.

Wooleen Station offers an intimate stay experience where guests are invited to step right into the homestead. The farmhouse, which is listed with the National Trust, has seven bedrooms and visitors are welcome to not only spend the night, but also share a meal with owners Frances and Dave. There are guesthouses separated from the homestead by a short walk, as well as a camping ground with sites along the Murchison River. Home to an array of animals, birdlife and seasonal wildflowers.

As an active sheep and cattle station, you can fully immerse yourself into rural country life at Nambung Station with its walking trails, wildlife and a sky of stars. Surrounded by 5,000 acres of farmland, it is open to the public all year round. Offering both self-contained accommodation and a spacious caravan park, there is bound to be a spot for you or the whole squad.

Meanwhile, people seeking an ultimate oceanfront experience might head to

Quobba Station, a working pastoral station boasting a western border of 80 kilometres of Indian Ocean coastline. From a hard deck safari tent, you'll have impressive views of the sweeping turquoise waters and be able to step straight onto the sand when you wake in the morning.

For many, farming is generational, with a love of the land innate and instilled from a young age. A new appreciation for maintaining the lush soils and aggregate conditions has emerged with farmers having a greater understanding of the importance of preserving the land for future generations. By exploring the Coral Coast and being able to travel through this farming country, visitors are left with a newfound appreciation for the lifestyle of families running these businesses.

When thinking of the quintessential idyllic Australian country lifestyle, you're probably picturing Warroora Station. Here, where country meets coast, second-generation farmer Marty Horak runs his cattle through dusty pastures, whilst his Swiss-Alps hailing wife Muriel attends to their homestead. A trio of children splash in the lapping shores of the Indian Ocean or run through paddocks on their way back to the farmhouse.

While it paints a picture of country romanticism, the reality, says Muriel, is hard work and a demanding lifestyle. And it's a lifestyle that the family enjoys sharing with others, as they open their home to enable visitors to have a small taste of their pastoral life as they travel through the Coral Coast.

"The vast, rugged landscapes and remote wilderness offer a rare opportunity to connect with the land, whilst also offering insight into the rich pastoral heritage that has shaped this region for generations. It's more than just a holiday - it's a transformative experience that fosters a genuine appreciation for the ecosystems and the lifestyle that sustain us," says

To stay at Warroora Station is to experience a unique type of remoteness. The farm occupies 265,000 acres which stretches

along 50 kilometres of incomparable Indian Ocean coastline, allowing visitors to experience the best of both West Australian coast and bushland in one visit.

"A station stay allows you to dive into the authentic rural lifestyle and immerse yourself in the outback in a way that's both meaningful and memorable."

Having both grown up on the land, husband-and-wife team Justin and Rachel Steadman never considered any life but farming. At Wooramel Station, the Steadman's approach is centered around maintaining the land for future generations. A third-generation pastoralist, Justin has been excited to take an aggressive approach to land regeneration. The family made the choice to move away from traditional sheep production and into cattle to encourage this regeneration and ensure the health of the land for future generations.

"Working this land every day, you're constantly watching the changing face of the landscape and immersing yourself in your environment so that you notice small changes that give insight into the flora and fauna around you. It's about being a part of the bigger picture, contributing to the community and being responsible caretakers of the land. When you come home physically exhausted after a hard day's work, being able to laugh and share this with your children because they've been by your side reminds you what it's all about."

The guest experience is one deeply centered in reconnecting with nature and self. At Wooramel River Retreat, quests

are invited to embrace the serenity whilst setting up camp under towering gums and wandering the riverbanks, pausing for a dip in the healing, mineral-rich artesian baths.

Having experienced a few dry years at their property Bullara Station, Tim and Edwina Shallcross have a renewed focus on taking care of the sweeping country where they live. The pair boast a heritage of farming, with the cattle station once belonging to Tim's father. While it has long run cattle herds, they have reduced the number of animals and opened their doors to visitors.

Here, guests are invited to pitch a tent in the rustic, nature-based campground surrounded by cattle, horses and goats, or opt for a more secluded stay in one of the available safari huts, bell tents or cottages. Whatever accommodation option you choose, the experience is sure to be wholesome and grounding, says Edwina.

"It's a very authentic experience that sometimes comes with a bit of dust and a few swear words from the workshop," says Edwina. "The family are on the ground day-to-day, so the interaction between staff and guests is something we pride ourselves on."

Edwina and Tim's aim is to facilitate connections between their guests through food and conversation. With a paddockto-plate ethos, the station uses its own grassfed beef in its on-site restaurant, The Table. And you won't want to miss Bullara Station's iconic Friday Burger Nights, with live music, good food and great company.



The vastness, beauty and hospitality of station country is available for all to visit and enjoy. From camping, glamping and homestead stays, there's accommodation and experiences to suit everyone. Not all stations are open year-round, so be sure to check ahead, and get ready for a unique opportunity to learn more about how this land is being farmed and managed for generations to come.









along the banks of the river or take in the dramatic dips and rises of the Kalbarri National Park from lookout points along the cliff edges. A popular walking trail is the Z-Bend River Trail, a 2.6-kilometre walk that follows the twists and turns that have been etched into the sandstone gorge by the Murchison River. From a lookout you can take in the whole trail, but descending into the valley offers opportunities for a dip in the river. There's also the Loop Hike, a challenging 8-kilometre walk through

the gorges, along the riverbank, past cliffs and coast through to secluded swimming spots. Heading to the coast of the National Park, you will find beautiful coastal walks such as the **Bigurda Trail**, which has striking cliff edges and many great lookouts where you might spot Humpback Whales during their migration along the Coral Coast.

During the wildflower season from late July through to early October, **Wildflower Country** comes into its own as the local landscape transforms into a carpet of multi-hued native flowers. With fields of orchids and carpets of colourful everlastings, old trails feel like new with the change of season.

Mullewa has an incomparable wildflower display and boasts numerous trails that allow visitors to wander through the native blossoms. During peak wildflower season, explore the Mullewa Bushland Trail or Mullewa Wildflower Walk, which are both less than 3-kilometres long, or traverse the Plateau Loop Trail, a 3.2 kilometre walk through ancient eucalypt woodland carpeted with colourful flowers, located just outside of Mingenew. For something different, the Lakes Lookout Walk Trail is a 2-kilometre walk from the town centre of Carnamah to the scenic Yarra Yarra Lakes lookout. Visit at dawn, dusk, or even during nightfall, to see the wonders of the sky reflected in the still lake waters.

A hub of culture and history along the Coral Coast, **Geraldton** offers something to suit everyone as coast, country and city coincide. Head to Chapman Valley to explore walking paths through wildflowers or try an exhilarating mountain bike trail. Adventure seekers might hit the 9.8-kilometre **Chapman River Regional Park Nature Trail** and avid cross-country mountain bikers can try the skills park and

TIPS FOR HIKING THE CORAL COAST



Given the remote nature of many of the Coral Coast trails, visitors should come prepared. The region's many hikes and trails are best explored from March-October to avoid the extreme temperatures of the summer months, and visitors will need to carry sufficient water to complete their walk. Check in with the local visitor for any important updates.

pump track. History buffs have a choice of walks through the town, from the 2-kilometre West End Heritage Trail which takes in sights including the Esplanade Jetty, Geraldton Hotel and Trefusis Cordial Factory; the 4-kilometre Waterfront Heritage Trail, which passes along the local foreshore; through to the 2-kilometre Bluff Point Heritage Trail, which offers an opportunity to learn more about the indigenous significance of Geraldton and its surrounds. Art lovers will appreciate Rocks Laneway, where old meets new as visitors are immersed in a contemporary graphic art installation within the historic Marine Terrace.

Whether you'd prefer to feel the sand under your feet or take in the white capped peaks of the vast Indian Ocean from numerous lookouts, there's plenty of ways to explore the incredible coastline of Shark Bay. Get above the water and take in the sweeping coastline on the Wanamalu Trail, a 3.6 kilometre walk along the cliff tops of Cape Peron within the Francois Peron National Park (4WD access only). Closer to town the Eagle Bluff Boardwalk offers a short 400 metre meander over the shallow waters of Henri Freycinet Harbour to see the marine life below; while the Boolbardi Walk is a 600-metre coastal walk that takes in a local indigenous fishing trap that

remains partly submerged even in low tide. Or the **Nicholson Point Walk** offers a 5-kilometre meander through shrubland so you can enjoy local plant and bird life and visit picturesque Little Lagoon, which is a perfect place to cool down with a swim in the clear shallow pools.

From **Exmouth**, explore the impressive landscapes of the Cape Range National Park. Within the National Park is Yardie Creek, where water flows between the incredible cliffs of the Yardie Creek Gorge offering an inexplicable juxtaposition of deep blue waters and red limestone cliff faces. While the gorge can be explored by boat, the designated trails allow you to experience the majesty of the valley firsthand as well as the opportunity to spot the rare black-footed rock wallabies basking in the morning's first rays. The Yardie Nature Trail is an easily navigated walk on largely flat limestone, with views of the creek and out towards Ningaloo Reef. One of the longest fringing reefs in the world, Ningaloo Reef forms part of Ningaloo Marine Park. Branching off from this is the Yardie Creek Gorge Trail, a more difficult descent into the valley which is better suited to experienced hikers. Mandu Mandu Gorge is a class 4, 3-kilometre hike that also offers stunning views overlooking Ningaloo Reef.





The Coral Coast is not only renowned for its stunning landscapes and pristine beaches. It is also a vibrant hub for fresh food and produce.

With its abundance of seafood, fruit and vegetables, it's no surprise that many of the area's restaurants and cafes adopt a farm-to-table approach, which not only supports the local economy but also ensures that dishes are made from the freshest ingredients.

So what makes the Coral Coast so unique when it comes to food?

Top of the list is the freshness and variety of its seafood. The coastal waters are teeming with hundreds of species of fish and fishermen bring in daily catches of Western Rock lobster, Shark Bay prawns, Abrolhos Island scallops, Blue Swimmer crabs, emperor, mackerel, pink snapper and bream, to name just a few.

If you're looking for local, wild-caught seafood to throw on the BBQ, there's numerous fresh fish suppliers dotted up and down the coast. Take home your catch of the day without having to throw in a line by dropping into one of the numerous fish trucks, fish factories or seafood suppliers.

For those who prefer to enjoy their seafood already prepared, head to **Skeetas Restaurant and Café** at the Geraldton Marina and take in views of the ocean whilst enjoying locally sourced Coral Coast seafood.

Start your day right at **Flow Café** in Geraldton, where they thrive on producing amazing food and bringing people together.

In Cervantes, you can join a lobster



catching or factory tour to get a first-hand look at this multi-million dollar industry. Afterwards, feast on Western Rock Lobster caught from the Cervantes marine park reserve before being hand delivered to the adjoining **Lobster Shack**. Enjoy a seafood platter with succulent lobster, fish, prawns and abalone from the restaurant's beachside deck overlooking the Indian Ocean.

Other great experiences include casual dining at **Southerly's Tavern & Restaurant** in Dongara, or for the more adventurous, there's Catch & Cook lobster tours in Cervantes, Kalbarri and Geraldton that allow you to catch crays and then indulge in a lobster feast afterwards.

Finlay's Kalbarri has a long history in the seafood industry, growing from humble origins as a snapper exporter to become an open-air restaurant with great food, craft beers and a quirky atmosphere. It has an extensive seafood menu (with options for meat eaters and vegetarians too) and boasts its own onsite brewery, aptly named Finlay's Brewing Co.

Also in Kalbarri is the **Pelican Café**, which is a perfect spot to enjoy breakfast with a view and then meander across the road to witness the pelican feeding from 8.45am daily.

For something heartier you'll find **Burnt Barrell** in Nanson serving up barbecue and beer. From the meat rubs to the fresh bread, everything is home-made and the attention to detail shows.

Further up the coast, Carnarvon is considered the horticultural heart of the Coral Coast and is well-known for its bananas, mangoes, asparagus, papaya, herbs, rockmelons, tomatoes and capsicums.

Farm shops and growers markets are an ideal way for travellers to discover the range and exceptional quality of this local produce, whilst also having an opportunity to meet the farmers and plantation owners. You'll discover farm stalls and pop-up shops on Carnarvon's Fruit Loop Trail, with the 10km round trip meandering around plantations that line the banks of the Gascoyne River. There's also the Gascoyne Growers Market, which is held in Carnarvon each Saturday from May through to October.

Timing your visit with one of the local food festivals is another great opportunity to learn more about the abundant produce that makes the Coral Coast so special. The Gascoyne Food Festival takes place in August each year and features cooking demonstrations by visiting WA chefs as well as food stalls and live music. There's also the annual Shore Leave Festival in Geraldton, which celebrates all things seafood, adventure and food with farm and factory tours, long table lunches and paddock-to-plate events.

Satisfy afternoon sugar cravings at **Sweet Ningaloo**, with outposts in both Coral Bay and Exmouth. Age old tradition meets contemporary creativity here, with artisan

gelato made to traditional Italian recipes with unique flavour combinations.

To complement all the food offerings, the Coral Coast also boasts plenty of watering holes featuring locally made beers and spirits. Exmouth's iconic Froth Craft Brewery is an award-winning microbrewery and restaurant that has created over forty beers since its inception. For something a little stronger, 30 Knots Spirits in Geraldton produces small batch gin and rum, with the distils taking inspiration from both the region and locally available ingredients.

It's certainly a foodie's paradise around the Coral Coast. Whether you're stocking up on the freshest of produce to whip up a storm in your own kitchen, or you'd prefer to sit back and relax at one of the many restaurants and bars between Cervantes and Exmouth, there's plenty of taste sensations waiting to be discovered.







Discover a world above as Australia's Coral Coast reveals some of the most stunning night skies in the Southern Hemisphere. With pristine dark-sky locations and minimal light pollution, this region invites you to experience the magic of stargazing, from the Milky Way's celestial glow to breathtaking meteor showers.

SEASONAL HIGHLIGHTS

JANUARY - APRIL

After a fiery Coral Coast sunset, look west to spot Venus, the brightest "star" in the evening sky (Jan - mid Feb). As darkness deepens, turn your gaze southward to find the Small and Large Magellanic Clouds, two satellite galaxies of the Milky Way. These glowing, cloud-like formations are only visible from the Southern Hemisphere, making them a special treat for stargazers. During these months, you'll also notice Orion's Belt high in the night sky, a celestial marker for stargazing enthusiasts.

APRIL - OCTOBER

This is prime time to witness the Milky Way in its full splendor. In April, watch it rise gracefully from the southeast, its dense band of stars glowing brightly. By mid-year, it spans the night sky, stretching high overhead and revealing its most vivid details. Among these is the Aboriginal constellation "Emu in the Sky", formed by the dark spaces between the stars rather than the stars themselves. The emu's elongated shape stretches across the Milky Way, with its head near the Southern Cross and its body aligning with the thickest section of the galaxy. As October approaches, the Milky Way begins to tilt and set toward the western horizon. Don't forget to look for Alpha and Beta Centauri, the two pointers to the Southern Cross, which shine prominently during this time.

NOVEMBER - DECEMBER

Meteor enthusiasts will be thrilled by the Leonid Meteor Shower in mid-November, known for its fast, bright meteors streaking across the sky. This celestial display is followed by the **Geminid Meteor Shower** in December, one of the most reliable meteor events of the year, with over 100 meteors

visible per hour under ideal conditions. These "shooting stars" are actually tiny grains of cosmic dust that burn up upon entering Earth's atmosphere, leaving brilliant streaks of light in their wake. Pair the meteor showers with a moonless night for a truly unforgettable stargazing experience.

HOTSPOTS

There are a plethora of locations perfect for stargazing on the Coral Coast. Look out for still waterways and lakes that reflect the stars, making for amazing astrophotography.

Astrotourism towns - Cervantes, Coorow, Mingenew, Three Springs and Shark Bay

Cervantes - Lake Thetis - just 1 km from Cervantes is Lake Thetis, hidden from the town's lights

Nambung National Park - The Pinnacles Desert is known for its dazzling night skies

Carnamah - the Yarra Yarra Lakes Lookout

Coorow - Touche Road Lakes and Coorow Farm

Mingenew - Yandanooka Siding, Coalseam Conservation Park and Depot Hill

Greenough - Flat Rocks Rd. South Greenough

Kalbarri National Park - inland gorge sites including Meanarra Hill, the Kalbarri Skywalk, Nature's Window and the Pink Lake

Exmouth - Vlaming Head Lighthouse, Cape Range National Park and Sal Salis, a designated dark sky area

Shark Bay - Denham and Monkey Mia beaches and Eagle Bluff

Red Bluff - North of Carnarvon you will find Quobba Station, famous for stargazing

Carnarvon - Quobba Lighthouse and Dwyer's Leap

Station Stays - Our Station Stays offer impressive views of the night sky

Carnarvon Space and Technology Museum - discover just how important this tracking station was when man first landed on the moon.

TOUR OPERATORS IN THE REGION

Autopia D'Guy Charters Wula Gura Nyinda Eco **Cultural Adventures Australian Pinnacle Tours** Wooramulla Eco Cultural Journeys **Eco Abrolhos Cruises**



Australia's Coral Coast offers incredible stargazing opportunities, as the Milky Way shines bright above ancient otherworldly landscapes.



Gain a fascinating insight into the world's oldest living culture as you spend time with the ancient custodians of the land and soak up their breathtaking connection with the natural world. There are a range of indigenous experiences offered throughout Australia's Coral Coast, from guided tours to art galleries, cultural centres and drive trails.

WULA GURA NYINDA ECO **CULTURAL ADVENTURES Shark Bay**

Join Wula Gura Nyinda Eco Cultural Adventures for a unique life changing experience never to be forgotten. They offer a range of Aboriginal cultural experiences, kayak and wildlife adventures, four-wheel drive tours, and overnight and extended tours in the magnificent Shark Bay World Heritage Area. Where the red sand from the desert meets the blue water of the Indian Ocean, immerse vourself in nature and indigenous culture to discover the ancient traditions of local Aboriginal people.

YAMAJI ART CENTRE | Geraldton

Located in the heart of Geraldton, Yamaji Art Centre provides professional services to support and develop Aboriginal artists living in the Lower Murchison region of Yamatji Country with a focus on sustaining cultural maintenance and arts practice while creating economic benefit. Yamaji Art Centre gives visitors an insight into the heritage and cultural stories of the Yamatji people.

YAMAJI DRIVE TRAIL | Geraldton

Yamatji is the name used to collectively identify Aboriginal people from the Midwest, Murchison and Gascoyne regions of Western Australia. The term

Yamaji comes from the Wajarri language and means "man" or "human being". From the sandy beaches of Champion Bay, the tranquil waters of the Chapman and Greenough Rivers, to the red dirt landscapes of the lower Murchison, the Yamatji Drive Trail encompasses history, art and natural beauty. The Trail can be driven in 1 to 2 days, depending on how long you choose to stay at each site. Accommodation options are available in Geraldton, Greenough and Mullewa.

IRRA WANGGA LANGUAGE CENTRE | Geraldton

Housed within Geraldton's Bundiyarra Cultural Precinct, the Irrra Wangga Language Centre works to preserve, share and promote the languages of the region's Aboriginal People. Here you can read and purchase books that recount Indigenous stories in language, with English translations, with some books coming complete with an audio pen which enables you to hear the stories in the words of the elders who spoke them. Be sure to set aside time to also visit the Aboriginal Yamatji War Memorial at Bundiyarra and pack a picnic lunch to enjoy on the grounds.

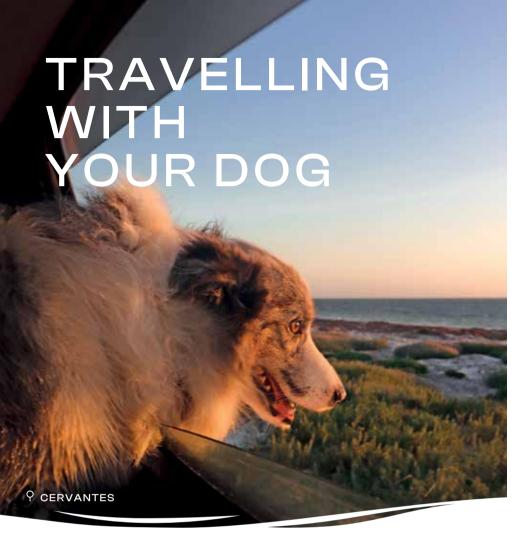
GWOONWARDU MIA | Carnarvon

Gwoonwardu Mia Gascoyne Aboriginal Heritage and Cultural Centre is a multipurpose centre that celebrates local culture and country. Based in Carnarvon, the centre has worked with people from each of the local language groups to celebrate and share their stories and culture. As you walk through the interpretive centre, you'll explore many themes ranging from stories of the land to the ancient and continuing culture of the region, through to station stories and tales from the town of Carnarvon. Explore exhibits like the Sky Dome, which showcases a timelapse video of a starry sky, with commentary about the ancient art of stargazing for the Aboriginal community.

WOORAMULLA ECO CULTURAL JOURNEYS | Carnaryon

Wooramulla Eco Cultural Journeys was born out of a lifelong dream and passion, a passion for Rennee to share her Yinggarda heritage and culture, a passion for her country — the landscapes, the plants and the animals, and most of all, a passion for sharing this connection to country and culture with visitors to the region. With multiple tour experiences available you can share in the stories of Carnarvon including its flora and fauna, the stories of the stars in a stargazing tour or be enchanted by the Burrowing Bees (seasonal).

visit waitoc.com.au



Planning a holiday but can't bear the thought of leaving your pet at home? There are plenty of places within the Coral Coast that are pet-friendly. It's important to plan ahead as pets are not permitted in national parks and on certain beaches within the region.

NATIONAL PARKS

Western Australia's national parks are highly prized, with two Coral Coast areas also recognised as UNESCO World Heritage sites, providing a range of experiences for visitors and locals alike. As much as we love our domestic pets, there is a chance they will harm native animals.

Therefore, pets and other domestic animals are not permitted in national parks, but there are a few exceptions:

- Certified and trained assistance animals are permitted into a national park
- · Your animal may travel in a boat in marine parks but must not enter or exit the boat within a marine park or nature reserve.

Some good reasons why they are not permitted:

- · Poisonous baits (1080) are often laid to control foxes; these are fatal to domestic animals
- If threatened, kangaroos and goannas may defend themselves and cause injury to domestic animals
- The sight, sounds and smells of pets can cause native animals great stress. It may even cause them to leave their homes and their young unprotected
- It is an offence (penalties will apply) to bring a domestic animal into a national park.

Dogs must be kept on a leash at all times when permitted within the region, unless stated otherwise.

INDIAN OCEAN DRIVE

- · Nambung National Park: no access, free basic dog kennels for park visitors are located at the Cervantes Rangers Station, which is open 7 days per week between 8am and 4:30pm. Call +61 8 9688 6000 for more information.
- · Lesueur National Park: no access
- · Stockyard Gully National Park: no access

KALBARRI

- Blue Holes, Red Bluff and Chinaman's Beach: no access
- · Kalbarri National Park: no access, this includes the inland gorges and coastal cliff lookouts
- Pelican feeding area: no access between 8am and 9.30am daily

SHARK BAY

- Shell Beach: not on the beach; allowed in the car park
- · Monkey Mia: not in the dolphin interaction area; on lead in other areas of Monkey Mia
- Stromatolites: not at the car park or boardwalk: permitted at the Telegraph Station
- Francois Peron National Park: no access, heavy 1080 baiting
- Dirk Hartog Island: no access, heavy 1080 baiting
- Edel Land and Steep Point: no access, heavy 1080 baiting

NINGALOO

- · Carnaryon Caravan Parks and Accommodation: Almost all caravan parks are dog friendly including Wooramel River Retreat, Warroora Station and Quobba Station.
- Carnarvon: There are several designated off-lead walking areas in town as well along many of the beaches.
- Coral Bay: all beaches, no access
- · Golf Club Beach, Exmouth: off lead beach zones
- McLeods Beach, Exmouth: off lead beach
- · Pebble Beach, Exmouth: pet friendly, full access
- · Bundegi Beach, Exmouth: small exclusion
- Cape Range National Park: no access, heavy 1080 baiting
- Ningaloo Reef (from Lighthouse Bay in Exmouth to Red Bluff in Carnarvon): no access, designated turtle sanctuary
- Mount Augustus & Kennedy Range National Parks: no access, heavy 1080 baiting

TIPS FOR TRAVELLING WITH YOUR PET

Coral Coast is home to a range of pet friendly locations from accommodation to restaurants. Visit australiascoralcoast.com/plan/pet friendly for more information.

EVENTS CALENDAR

With food festivals, local grower's markets, wildflower displays, sporting events, and everything in between, here are some of the events being hosted in the Coral Coast in 2025.



Ŷ NINGALOO SKY FESTIVAL

JANUARY 12-14 Carnarvon Windfest Carnarvon

MARCH 14 - 22 GAMEX 2025 Exmouth

APRIL 3 - 6 **Kickstarters Gascoyne Dash**Carnaryon and Gascoyne Junction

APRIL 10 - 13 Gascoyne Dash Carnarvon

APRIL 18 - 20 Jamba Nyinayi Festival Coral Bay

APRIL 23 - 27

Shore Leave Festival

Geraldton

APRIL 23 - 24 Abrolhos Long Table (Shore Leave Festival) Geraldton APRIL 23 - 27
The Helm (Shore Leave Festival)
Geraldton

APRIL 26
Mid West Paddock to Plate
(Shore Leave Festival)
Geraldton

MAY 16 - 23 Shark Bay Fiesta Denham

MAY 21 - JUNE 01 Carnarfin Carnaryon

MAY 26 Melbourne International Comedy Festival Exmouth

JUNE 14 - 15 Smokin Barrel Fest Chapman Valley

JUNE 27 - 29 Ningaloo Sky Festival Exmouth AUGUST - SEPTEMBER Gascoyne Food Festival Gascoyne region

AUGUST 12 - 31 Beats in the Bay Shark Bay

AUGUST 28 - 31

Outback Bloom Festival

Mullewa

SEPTEMBER 26 - OCTOBER 5
Cervantes Bi-annual Arts Festival
Cervantes

NOVEMBER 22 - JANUARY 25 The Mid West Art Prize Geraldton

FIRST SATURDAY OF EVERY MONTH (check with Visitor Centre for changes) Dongara Markets Dongara Town Park

EVERY MONDAY DURING SCHOOL HOLIDAYS Kalbarri Community Markets Kalbarri



NATURE'S CALENDAR

PRODUCE SEASON IN CARNARVON

Bananas & Papayas

Year-round

Seafood

Year-round

Tomatoes, Chillis, Cucumbers, **Butternut Pumpkins**

Year-round

Winter Vegetables

May - August

Melons

October - April

Grapes

November - January

Mangoes & **Tropical Fruits**


November - March

WILDLIFE CALENDAR

	Best Time	Best Spots	
Whale Sharks	March - July	Coral Bay & Exmouth	
Humpback Whales	July - October	Coral Bay & Exmouth	
Orcas	July - August	Exmouth	
Turtles	Nesting: Dec - Feb Hatching: Jan - Mar	Dirk Hartog Island, Ningaloo & Mackerel Islands	
Manta Rays	Year-round	Coral Bay	
Dolphins	Year-round	Abrolhos Islands, Kalbarri, Monkey Mia & Ningaloo	
Australian Sea Lions	Year-round	Jurien Bay, Geraldton & Abrolhos Islands	
Dugongs	Year-round	Shark Bay & Ningaloo	
Emus	Year-round	Denham town, Shark Bay & Exmouth town	
Kangaroos	Year-round	Nambung National Park, Jurien Bay, Port Denison, Kalbarri, Shark Bay, Carnarvon	
Birdlife	Year-round	Stockyard Gully National Park, Abrolhos Islands, Kalbarri National Park & Cape Range National Park	
Black Footed Rock Wallabies	Year-round	Cape Range & Kalbarri National Parks	
Echidnas	Year-round	Indian Ocean Drive, Kalbarri, Shark Bay & Exmouth	

ACTIVITIES

	Best Time	Best Spots		
Eating Rock Lobster	Year-round	Cervantes, Geraldton, Kalbarri		
Stargazing	Year-round	Astrotourism towns, National Parks, Lake Thetis. Yarra Yarra Lakes, Kalbarri and Carnarvon		
Surfing	March – October	Dongara, Port Denison, Kalbarri, Geraldton, Red Bluff, Exmouth		
Wildflowers	July – October	National Parks: Nambung, Lesueur, Coalseam, Kalbarri, Shark Bay and Cape Range Towns: Mullewa, Coorow, Three Springs, Chapman Valley, Kalbarri		
Windsurfing	October – April	Leeman, Dongara, Denham, Geraldton, Carnarvon, Exmouth		
Beach Fishing	Year-round	Cervantes, Jurien Bay, Port Denison, Kalbarri, Shark Bay, Carnarvon, Exmouth		
Deep Sea Fishing	January – September	Abrolhos Islands, Kalbarri, Carnarvon, Coral Bay, Exmouth		



(\) 10 DAYS

🛱 1 APRIL TO 31 OCTOBER

The 1,250km (800 miles) Coral Coast Highway between Perth and Exmouth is one of Australia's great scenic drives, and has been referred to as one of the Greatest Road Trips on Earth. Along the way, you will discover some of Australia's best known and most loved attractions and two of Western Australia's three World Heritage Areas - Shark Bay and Ningaloo.

Your journey starts with charming fishing towns, the otherworldly Pinnacles Desert. friendly sea lions, hidden caves and picturesque wildflower country. Wander along walk trails, and be awestruck at night by billions of stars before arriving at vibrant Geraldton with its rich maritime history. Soak up the city's culture, and take a flight or cruise to the pristine Houtman Abrolhos Islands.

Continue on to explore the ancient gorges and striking coastal cliffs of Kalbarri, see the world's oldest and largest living fossils and breathtaking landscapes in Shark Bay. Carnarvon, WA's food bowl, is the southern gateway to Australia's largest fringing reef -Ningaloo, where you can swim with the 'Big 3': whale sharks, manta rays and humpback whales with tours departing Exmouth and Coral Bay. Coral Bay is a marine-lovers paradise, while Exmouth juxtaposes the beauty of the reef with the rugged splendour of Cape Range National Park.

Landscapes of every colour, incredible wildlife and marine interactions, foodie experiences and carefully crafted brews await.

DAY 1

FLY PERTH TO LEARMONTH AIRPORT, EXMOUTH

Take a morning flight from Perth to Learmonth Airport (gateway to Northern Ningaloo) with Qantas. Collect your Avis hire car and drive north to Exmouth.

Once you have entered Exmouth, stop at the Ningaloo Aquarium and Discovery Centre to learn about the area's history and marine life. Explore the town's breweries and eateries and make sure you've booked your mega-fauna tour.

Consider driving from Exmouth town to the Ningaloo Reef for a snorkel. If you're timepoor, the closest beaches to town and best for swimming are Bundegi and Town Beach.

If you're a diver, then a dive off the Navy Pier is an absolute must-do experience.

Overnight: Exmouth

DAY 2

SWIM WITH SOMETHING BIG!

When visiting Ningaloo Reef, be sure to swim with one of the Big 3! Whale sharks, manta rays, humpback whales; also turtles, tropical fish and much more.

All mega-fauna tours are a full day because our tour operators have world-class, lifechanging experiences to show you! Whale sharks and humpback whales are seasonal. Manta rays are year-round. Tours departing from Exmouth and Coral Bay.

Overnight: Exmouth or Coral Bay

DAY 3

EXMOUTH TO CORAL BAY (152 KM / 1.5 HRS)

Get up before the sun - Exmouth is one of the few places where you can see the sun rise and set over the ocean.

Top spots to see sunrise are at Town Beach, Shothole Canyon and Charles Knife Canyon. Why not consider a scenic flight over the Ningaloo Reef and Cape Range National Park with Ningaloo Aviation or **Birds Eye View?**

Driving south to Coral Bay, call into Bullara Station, a top spot for homemade scones and barista coffee.

Arriving in Coral Bay, consider an afternoon snorkel tour, exploring secret and hardto-reach Ningaloo Reef locations. Don't want to get in the water? Join a glassbottom boat tour of the reef with snorkel opportunities optional.

Treat yourself for a day well done with some delicious gelato from Sweet Ningaloo.

Overnight: Coral Bay

DAY 4

CORAL BAY TO CARNARVON (238 KM / 2.5 HRS)

Drive south towards Carnarvon. On your way into town pick up fresh local seafood and produce on the Fruit Loop Drive Trail, including the famous chocolate-coated bananas.

For a cultural experience visit Gwoonwardu Mia Aboriginal Heritage and Cultural Centre which celebrates the region's Aboriginal heritage or join a tour with Wooramulla Eco Cultural Journeys. Visit the Carnarvon Space and Technology Museum and discover the little-known history of the role Carnarvon played in the

manned space program and the Australian communications industry. You'll be able to see the highly visible OTC Satellite Dish up close.

Overnight: Carnarvon

DAY 5

CARNARVON TO SHARK BAY -(335 KM / 4HRS)

Get up early to explore some incredible beaches around Carnarvon. Approximately 40km south of Carnarvon, stop at Bush Bay and New Beach for a swim and picnic. Consider a stay or stop over to Wooramel River Retreat and enjoy a soak in their artesian hot baths.

Turning right onto World Heritage Drive, stop at Shell Beach before visiting the Shark Bay Discovery Centre to learn about the area via displays; soundscapes, footage and interactive multimedia. Travelling with children? They will love the nature playground opposite the Centre.

Enjoy a sunset wildlife cruise from Monkey Mia before dinner.

Overnight: Denham or Monkey Mia

DAY 6

EXPLORE SHARK BAY

Wake up early to meet the Monkey Mia bottlenose dolphins who visit the shores daily from 7:45am.

Afterwards, get up close to more of Shark Bay's natural attractions; explore Dirk Hartog Island, join a 4WD day tour to Francois Peron National Park for a rugged adventure, enjoy a picnic at Little Lagoon, indulge in a dip in the hot artesian waters of Peron Heritage Precinct, or find one of (many) private beaches in Denham or Monkey Mia for kayaking or swimming.

Overnight: Denham or Monkey Mia

DID YOU KNOW?



Ningaloo Marine Park, off the coast of Exmouth and Coral Bay, is the only place in Western Australia where you can experience an in-water interaction with whale sharks, humpback whales and manta rays.





DAY 7

SHARK BAY TO KALBARRI (385 KM / 4.5 HRS)

Wake up early, pack drinks and a snack and head out to the highway. Follow signs to Eagle Bluff for expansive views over the Indian Ocean. Between Eagle Bluff and Denham, stop in at Ocean Park Aquarium, a marine life rehabilitation centre, with stunning views from its restaurant Oceans. which overlooks Tinkerbell Flats.

Driving south on the highway, take the turn for Kalbarri and stop in at the Kalbarri National Park. Make sure to visit Nature's Window and the Skywalk. Want to see it all from the air instead? Enjoy a scenic flight over Kalbarri and the pink lake, Hutt Lagoon.

End the afternoon watching surfers at Jacques Point followed by dinner at Finlays, Kalbarri's only microbrewery.

Overnight: Kalbarri

DAY8

EXPLORE KALBARRI

Wake up early for the pelican feeding on the foreshore daily from 8.45am. While in Kalbarri, snorkelling at Blue Holes is popular with big and small kids. Continue the adventures with a Quad Biking tour at Wagoe Beach, about 20km south of Kalbarri or from Murchison Station, 12km east of the town.

Families will love swimming in the sheltered waters of Chinaman's Beach, while the foreshore's Nature Playground will keep the kids well occupied. Hike the Bigurda

Trail along the Kalbarri Cliffs coastline, past Shellhouse Grandstand to Island Rock and Natural Bridge.

Overnight: Kalbarri

DAY 9

KALBARRI TO DONGARA-PORT DENISON (218 KM / 2.5 HRS)

Waking early, take George Grey Drive to make sure you see our pink lake, Hutt Lagoon, up close. Continuing south, stop in to Northampton and discover the town's rich history and Indigenous culture.

Take a day to learn about the **Houtman** Abrolhos Islands off the coast of Geraldton. Visit the Museum of Geraldton. shop for Abrolhos pearls at a local pearl shop, or enjoy a scenic flyover tour.

As you drive south to Dongara-Port Denison, stop at the leaning trees of Greenough. Spend sunset at the ANZAC Memorial Soldiers II before dinner overlooking the foreshore at Port Denison.

Overnight: Dongara-Port Denison

DAY 10

EXPLORE DONGARA-PORT DENISON TO PERTH

Before leaving Dongara, talk a walk along one of its many trails.

Back on the highway travel south towards Green Head. Spend some time bushwalking and spotting wildflowers (July to September) at Lesueur National Park.

CLIMATE

Australia's Coral Coast enjoys a warm climate year-round. Covering approximately 1100km of coastline from Cervantes to Exmouth, the region enjoys a Mediterranean climate in the south and a sub-tropical climate in the north. The best time to visit is between March and October, as wildlife experiences are the most impressive during this time. However, there is definitely plenty to see year-round!

The sun can be fierce at times, and sun protection is required all year. It is not uncommon for the Coral Coast to be affected by cyclones during the summer period. For more information, contact the Bureau of Meteorology on 1300 659 210.

AVERAGE SEASONAL TEMPERATURES (°C)

	Dec Feb	Mar May	Jun Aug	Sep Nov
Cervantes & Jurien Bay	30	26	20	23
Geraldton & Port-Denison	31	28	20	24
Kalbarri	33	29	22	26
Monkey Mia & Denham (Shark Bay)	31	29	23	26
Carnarvon	31	29	23	26
Coral Bay & Exmouth	37	33	25	31



REVERSE IT!

This itinerary can also be done in reverse. Visit australiascoralcoast.com to learn more.

Seeking something more adventurous? Skydive Jurien Bay offers 60 seconds of free fall with amazing views over the bay, plus a beach landing!

Stop into the coastal town of Cervantes and indulge in a seafood lunch at the Lobster Shack.

No trip to the Coral Coast is complete without a visit to Nambung National Park, home of the ancient Pinnacles Desert.


Return your hire car to the Perth Airport or CBD.

INDIAN OCEAN DRIVE

The Indian Ocean Drive is a scenic journey commencing north of Perth through to the outskirts of Dongara-Port Denison. The drive allows you to enjoy the coastal towns of Cervantes, Jurien Bay, Green Head, Leeman, Port Denison and Dongara.

It is a picturesque yet relatively short road trip, making the destinations an easy weekend getaway or the first port of call on your journey north along the Coral Coast Highway.





INDIAN OCEAN DRIVE HIGHLIGHTS



Visit the Pinnacles of Nambung National Park



Explore Stockyard Gully Caves, near Leeman (4WD only)



Camp at eco-campsites, Sandy Cape, Cliff Head and Milligan Island



Taste fresh seafood at the Lobster Shack, Cervantes



Land on pristine beaches with Skydive Jurien Bay



Experience a Sea Lion Tour, Jurien Bay



Spend the day at the picturesque Hangover Bay, Cervantes



Explore wildflowers in biodiversity hotspot Lesueur National Park, near Jurien Bay

TOP 3 TRAILS



Three Bays Walkway, Greenhead Iain Wilson Nature Trail, Badgingarra Lesueur National Park Trails





Best time to visit: Year-round



Distance from Perth to the Pinnacles: 189 km



ASK A LOCAL

Turquoise Coast Visitor Centre

67 Bashford St, Jurien Bay, WA 6516

4 +61 8 9652 0870

visitor@dandaragan.wa.gov.au
visitturquoisecoast.com.au

Dongara Port Denison Visitor Centre

9 Waldeck St, Dongara WA 6525

\(+61 8 9927 1404

☑ tourism@irwin.wa.gov.au

dongaraportdenison.com.au



CERVANTES

Known across the globe for the fascinating Pinnacles Desert in Nambung National Park, Cervantes serves as the ideal base to enjoy a range of land and water-based activities. The coastal town is home to beautiful beaches for fishing and swimming as well as offering tasty fresh seafood.

THE PINNACLES

Located in the Nambung National Park just 2 hours north of Perth, these incredible natural limestone structures formed almost 30,000 years ago. You can either drive around or wander through this otherworldly desert at all times of the day (National Park fees apply). Don't want to drive? Join a tour from Perth to experience this wonder in a day or as the start of a longer Coral Coast journey.

LEARN ABOUT LAKE THETIS & THROMBOLITES

Lake Thetis is one of only a few places in the world where you can see thrombolites, commonly regarded as "living fossils". It is believed that the lake became isolated from the sea approximately 4,800 years ago after sea levels dropped, and coastal dunes formed around the lake. Take a short walk along the 200m boardwalk (universal access) to the thrombolites where interpretive signage will give you an insight into what life was like at the dawn of time or continue along the path to complete the 1.5km loop walk around the lake.

A WORKING LOBSTER FACTORY

The Indian Ocean Rock Lobster Factory, or Lobster Shack, offers an insight into the region's multi-million dollar lobster industry by taking you on a journey through a live lobster processing plant. Pick up some delicious seafood to take away or enjoy a freshly cooked seafood meal at the beachfront restaurant and bar. The Lobster Shack also offers Australian sea lion tours (November - April), which takes passengers to the islands around Cervantes.

CERVANTES ART TRAIL

The Art Trail features 23 pieces of art throughout the town of Cervantes, and references a range of topics particular to Cervantes, from its Spanish history, to its relationship with the ocean. This trail was lovingly developed by the Cervantes Historical Society and features sculptures and murals constructed from a range of materials including scrap farm machinery parts. Collect an art trail map from the visitor centre on Cadiz Street.

LOOKOUTS

The Hansen Bay Lookout offers a picturesque view of the ocean, Lake Thetis and the Cervantes town site. For panoramic views of the Indian Ocean and Mount Lesueur, check out the Molah Hill Lookout located halfway between Cervantes and Jurien Bay. Another scenic lookout can be found in Beekeepers Nature Reserve about 18km north of Jurien Bay with views of the coastline, beaches and hectares of flora.

ADMIRE THE FLORA & FAUNA

Nambung National Park is a vast expanse of coastal heathland covering over 17,000 hectares and is home to a range of amazing native plants and animals. From late winter to the end of spring, wildflowers bloom spectacularly throughout the park, with species such as wattles, quandong, yellow tail flower, thick-leaved fan flower, white clematis, cockies tongues, parrotbush and banksia species all visible. Visitors will also delight in viewing wildlife such as western grey kangaroos, cockatoos, emus, bobtail skinks and the occasional bird of prey.

HEAD TO HANGOVER BAY & KANGAROO POINT

Located in Nambung National Park, Kangaroo Point and Hangover Bay are situated a short distance from the Pinnacles Desert. Facilities at both sites include barbecues, shelters and toilets. While Kangaroo Point is a great spot to launch the boat or enjoy a secluded BBQ or picnic, Hangover Bay lends itself to snorkelling, surfing and windsurfing.

Note: the area immediately north of Kangaroo Point is a marine park sanctuary zone.

WEDGE ISLAND

Wedge Island is located north of Lancelin and south of Cervantes on the Western Australian coast some 180 km north of Perth. The Wedge Island Protection Association (WIPA) was established in 1968 and continues to this day, with its objective to ensure we enjoy and protect the environment and community and to further the common interests of the association and its members. On your way through, visit Wedge Island to get a sense of the old pioneering spirit in the self sufficient lifestyle of yesteryear, a little slice of history.

JURIEN BAY

Twenty minutes drive north of Cervantes, Jurien Bay is a popular short-break destination offering a range of activities from wildflower spotting to snorkelling the Jurien Bay Marine Park, sea lion interactions and skydiving over pristine white beaches.

JURIEN BAY MARINE PARK


The Jurien Bay Marine Park is sheltered by a string of islands and reefs that make the surrounding ocean perfect for water activities. Signs at the main beach and boat harbour share information about marine species and bird life in the area. Swimming is safe in the tranquil inland harbour and beaches, with the marine park also offering excellent conditions for windsurfing, kitesurfing, recreational fishing and crabbing.

BEFRIEND AN AUSTRALIAN SEALION

Jurien Bay is home to one of the main breeding grounds for the rare Australian Sea Lion. Hundreds of sea lions live in the Marine Park, on the isolated Buller and North Fisherman Islands and Essex Rocks. Dedicated sea lion tours depart daily from Jurien Bay so you can get up close and personal with these friendly creatures.

SKYDIVE THE BAY

Get your adrenaline pumping and experience Jurien Bay from above! The multi-award winning Skydive Jurien Bay runs single, tandem and sports skydiving seven days a week.





EXPLORE SANDY CAPE

Sandy Cape Recreational Park, 13km north of Jurien Bay, is a small, sheltered bay offering great beachfront camping, swimming, snorkelling, fishing and sandboarding. BYO board for sandboarding or hire some from Jurien Bay. Licensed road vehicles are permitted and can use the beach between the high and low water line. Look for signage before fishing, as there are restrictions in certain places. There are 88 campsites in the main area which are accessible by 2WD, with eco toilets available, and camping is also permitted in the 4WD-only areas to the north and south of Sandy Cape.

Book your campsite online at spacetoco. com/space/jurien-bay-wa-sandy-cape-maincampground

Note: dogs are allowed at Sandy Cape, but need to be on a leash in some areas.

WWII REMAINS AT NORTH HEAD

4WD to North Head, following the tracks south from the Sandy Cape information bay, to find the well-preserved remains of a WWII radar installation with two intact shelters, original foundations and an underground tank. Due to their important military heritage, visitors are encouraged to treat the area and any remaining facilities with respect by parking in the designated parking area and walking the 300m to the shelters. Camping is not permitted and some areas are restricted fishing zones refer to local signage.

THE TURQUOISE WAY

The 13.5km Turquoise Way trail is a sealed walking and cycling track stretching along the coast from Jurien Bay's marina to Hill River (half-way to Cervantes). Hire a bike and follow the trail for stunning coastal and Hill River estuary views. The trail is flat for the northern half of the ride with some undulations in the southern half.

LESUEUR NATIONAL PARK

Lesueur National Park is a global biodiversity hotspot renowned for its extremely high native plant diversity the park contains over 1,100 species, amounting to 10% of Western Australia's known flora. Although stunning all year, the best time to visit is between August and October when wildflowers burst into bloom. Follow the 18.5km one-way sealed loop road to see the best that the scenic Mount Lesueur has to offer, or set off on one of the walk trails. Ranging from easy to hard in difficulty, there is a walking trail for everyone, the Gairdner Loop Trail, Yued Pondar Trail and Yonga Trail.



When travelling the Indian Ocean Drive keep an eye out for Echidnas, which can often be spotted during the day between Dongara and

GREEN HEAD

Green Head is a small, friendly coastal town offering pristine beaches and a laid-back lifestyle providing the perfect holiday atmosphere. Situated on a headland, Green Head offers awesome fishing, scuba diving, snorkelling and swimming, and is home to a resident population of endangered sea lions. Green Head comes to life with colour when wildflowers bloom in spring.

THREE BAYS WALKWAY

This 2.8km fully sealed walkway allows visitors to immerse themselves in the coastal landscape, experience its natural beauty and learn about the Aboriginal and European history of the area. The three bays along this walkway are the stunning South Bay, the picturesque and protected Dynamite Bay and the calm Anchorage Bay.

IT'S DYNAMITE

Dynamite Bay is ranked as one of Australia's best beaches. Enclosed by lowlying rocky cliffs, it's a safe swimming cove for children or novice swimmers.

MILLIGAN ISLAND

Between the towns of Green Head and Leeman you'll find Milligan Island, the only 'nature-based' short-term (maximum 72 hours) camping site within the Shire of Coorow. This eco-camping site is nestled behind a dune amongst vegetation and is ideal for RVs or self-contained travellers. Only a short walk from the campsite lies a tranguil beach, shallow reef and series of small rocky islands. The area is popular for swimming, snorkelling, kayaking, kite/wind surfing, surfing and fishing.



Green Head's white sandy beaches, secret islands and stunning reefs make it an ocean lover's dream



LEEMAN

Leeman is home to stunning turquoise waters, sandy white beaches and scattered islands harbouring diverse marine life. The coastline is popular for windsurfing and sailing, with picnic areas dotted along the way. Inland, you'll find the otherworldly Stockyard Gully National Park caves.

SURF & DIVE POINT LOUISE

The main surf break at Point Louise is a highlight for many, but its crystal-clear water is also a dream for snorkelling and diving. Marvel at the diverse array of tropical marine species along the reef or enjoy a kayak in one of the numerous bays a short drive north.

CAVING AT STOCKYARD GULLY

Discover ancient limestone caves leading to an underground river system in the Stockyard Gully National Park, 20km inland from Leeman. Accessible by 4WD-only via the Coorow-Green Head Road and Cockleshell Gully Road, lush vegetation and a sandy river bed lead to the caves, with a tranquil picnic spot in the original upstream area.

Note: torches are required as the caves are completely dark. Take care when visiting as the area is subject to flooding after heavy rains. Look out for bats in the caves, and bee hives near the entrance. Dogs and camping not permitted.





DONGARA & PORT DENISON

The twin towns of Dongara-Port Denison boast true coastal village charm, with the scenic Irwin River meandering between the two. Beautiful beaches provide ideal conditions for sailing, surfing, fishing, windsurfing, kitesurfing and swimming.

SIP ON WORLD-CLASS RUM AND GIN

Illegal Tender Rum Co is a multi-awardwinning rum and gin distillery in Dongara. Visitors can enjoy a tasting at the cellar door (Wed-Sun). Sip on some of their internationally acclaimed spirits, made using only high-quality Australian ingredients.

COMMEMORATE THE ANZACS

Located along Port Denison's Ocean Drive, opposite the lookout, stand 15 silhouettes of ANZAC soldiers made of sheet metal which commemorate the ANZACs and their role in WWI. The Shire of Irwin and the Dongara Retired Serviceman's League commissioned this beautiful visual memorial to serve as a tribute to the ANZACs and act as a reminder of their contribution to the country. The best time to visit is at sunset.

CAMPING AT CLIFF HEAD

Located among limestone cliffs and overlooking stunning turquoise waters, Cliff Head is a free nature-based campsite 38kms south of Dongara that's suitable for 2WD and large caravans. There are three camping sections – Cliff Head North, Cliff Head South and Cliff Head Central, the latter being the largest. Facilities include eco-toilets, undercover area with sunk benches and tables, and a communal fireplace. Campers can stay for 3 nights within a 28-day period for \$20 per vehicle per night. Visit *irwin.wa.gov.au* for more information.

MOVIES UNDER THE STARS

The Dongara-Port Denison Drive-In Cinema opened in the 1960s and is among a handful of its kind still operating in Australia. It screens new movies every second Saturday night from October until May and regularly during school holidays. Tune your car radio to the movie and gather on camp chairs or snuggle in the car to watch the big screen under the stars. An onsite kiosk offers meals and snacks.

FISHERMEN'S OBELISK & SEAFOOD

For sweeping ocean views, head to Port Denison's Obelisk. Stand on the boardwalk and watch the waves roll over the reef and the activity at the fishing boat harbour during lobster fishing season. Visitors can access seafood coming in on the boats, available for purchase from the local fish market.

WEEKEND MARKETS

Stop in at the Dongara Markets to stock up on local produce, arts and crafts. Held on the first Saturday of every month from 8:30am – 12:30pm at the Dongara Town Park.

DONGARA

THUNGARA & HERITAGE TRAILS

Dongara and Port Denison offer six walking trails, each with a different theme and point of difference. Traverse the towns' most scenic locations; stroll the banks of the Irwin River, enjoy scenic coastal views and spot native flora and fauna. Historical trails showcase the culture of the Shire of Irwin, including a 4km Heritage Walk which takes in 28 heritage buildings throughout the twin towns. See the visitor centre for more information on the historical trails.

HIT THE BEACHES

Take a stroll along the coast or cruise along South Beach in your vehicle. South Beach is ideal for surfing, body boarding and kitesurfing, especially between November and January when shore winds and rolling waves make it perfect for downwinders, whilst Leander Reef, Granny's Beach and Nuns Pool are great for stand-up paddle-boarding and snorkelling.



CRUISE ALONG THE INDIAN OCEAN DRIVE

ピタ YEAR ROUND (\) STAY FOR 3 DAYS, 2 NIGHTS

DAY 1

PERTH TO DONGARA (349 KM / 3.75 HRS)

Wake up early and head north along the Brand Highway towards **Dongara-Port** Denison and Greenough, a 4-hour drive from Perth.

Head north-east and spend some time at Ellendale Pool, a stunning water hole carved out by the Greenough River and Hill escarpment. Stay overnight for a small fee or visit for the day and enjoy a picnic, swim or kayak.

Travelling with kids? When heading back to the coast towards Dongara-Port Denison stop in at the **Greenough Wildlife Park** to get cosy with many of the rescued and rehabilitated Australian Wildlife.

Enjoy a sunset from the balcony of Southerlys Harbour View Bar and

Restaurant. If visiting in Summer, kick back at the **Drive-In Cinema**. Seeking a more DIY dinner? Located at the Port Denison harbor, visit the fish market which sells fresh local seafood.

Overnight: Dongara-Port Denison

DAY 2

EXPLORE DONGARA

Find the iconic war memorial featuring 15 ANZAC Memorial Soldiers cut from metal. The sculptures can be seen on the Ocean Drive, next to Nunn's Pool in Port Denison.

When in Port Denison, visit Illegal Tender Rum Co. to sample some of their award winning rum and gin.

Looking for a guided tour? New Leaf Connect is the only locally owned and operated small group and transport provider that can show you the best of the Mid-West region of Western Australia. A highlight is during wildflower season from August to October.

Stop at **Green Head** and explore the **Three** Bays Walkway, where you can enjoy a beach walk or swim in the sheltered bays of Dynamite, South and Anchorage Bays. Seeking a bushwalk instead? Try the new Yued Ponar Trail in Lesueur National Park. Enjoy the evening with fish and chips at the beach or marina.

Overnight: Jurien Bay or Cervantes

DAY 3

JURIEN BAY TO PERTH (218 KM / 2.5 HRS)

Wake up early and explore a little more. Take a **sea lion tour** in Jurien Bay, where you will encounter endangered Australian sea lions in their natural habitat, alternatively you can simply enjoy snorkelling in the crystal-clear waters. Want to get in the air instead? Skydive Jurien Bay offers 60 seconds of free fall with amazing views over the bay, plus a beach landing.

Driving south from Jurien Bay on the Indian Ocean Drive, stop at Lake Thetis and the Thrombolites. There is a 1.5km walking loop with a boardwalk to view these ancient micro-organisms. Enjoy lunch at the Lobster Shack in Cervantes.

Explore Nambung National Park the home of the Pinnacles. Visit the Interpretative Centre to learn more about the area before returning back to Perth. Want to see the Pinnacles in a day? Jump on a Perth return tour with Australian Pinnacle Tours, WA NT Tours or Autopia Tours.





Stay in Jurien Bay's contemporary holiday apartments, the perfect place to stay while enjoying the local attractions. Situated in the heart of town, we are a short walk to the main foreshore, cafés and restaurants.

The complex features self-contained one and two bedroom apartments as well as a number of studio apartments. Complimentary Wi-Fi, Foxtel, and parking.

7 Murray St, Jurien Bay **(**08) 9652 2062 ☑ admin@jurienbayapartments.com.au

jurienbayapartments.com.au





JOIN US ON AN UNFORGETTABLE SEA LION TOUR AND MEET THE PUPPIES OF THE SEA!





TURQUOISESAFARIS.COM.AU 1300 SAFARIS (1300 723 274) FIND US ON 100 GOO











RAC Cervantes Holiday Park

Our holiday park is the perfect base from which to explore Cervantes and the greater Turquoise Coast region. Choose from 2 and 3 bedroom poolside villas or shady powered and unpowered caravan and camping and pet friendly sites. Enjoy breakfast or lunch at Seashells Café or make the most of the award winning facilities, including nature playground for the kids, BBQ area, sparkling swimming pool and state of the art camp kitchen and recreation room.

35 Aragon Street, Cervantes Ph: (08) 9652 7060 • Freecall: 1800 871 570 www.racparksandresorts.com.au





NAMBUNG STATION STAY

Powered & unpowered campsites On-site caravans - air conditioned Farm tours • Quiet rural setting Seasonal wildflowers Clear night skies • Pet friendly

\(08 9652 4048

nambungstation.com.au

1 nambungstation



WA'S MOST INTERACTIVE MARINE LIFE EXPERIENCE



OCEANIC EXPERIENCE

Just over two hours north of Perth, at the gateway to Australia's Coral Coast, Jurien Bay Oceanic offers the region's best marine tourism experiences while actively contributing to marine life conservation. Our large, comfortable vessels, and small tour group sizes ensure a premium, more personal and memorable experience for our passengers. From swimming with playful Australian sea lions and exploring Jurien Bay's Marine Park on our daily snorkel trips, to catching and taking home your own Lobsters on our thrilling and educational Rock Lobster Catch and Keep Tour, we create adventures that rise above the ordinary as Jurien Bay's original sea lion tour operator!

As a certified PADI Dive Centre, we cater to scuba divers of all levels, with charters, courses, equipment hire and tank fills.

Our dedicated team of ocean professionals blend expertise, sustainability, dedication to customer service and genuine passion, ensuring once-in-a-lifetime encounters that showcase the wonders of Western Australia's coastline. Choose Jurien Bay Oceanic and make your holiday on Australia's Coral Coast truly unforgettable!

1225 Breakwater Dr, Jurien Bay Boat Harbour

**** 0432 806 234 iurienbayoceanic.com.au

@ @jurienbayoceanic











Get the rush with a tandem skydive over the spectacular Turquoise Coast and land on the pristine white beach of Jurien Bay Marine Park.

This will be the best experience of your whole life!

Phone 1300 Awesom (1300 293 766)

skydivejbay

skydivejurienbay.com



WILDFLOWER COUNTRY

Less than 2 hours drive north of Perth along the Brand Highway or Midlands Road, visitors will witness an abundance of colour as wildflowers bloom spectacularly during wildflower season (late July to early October). From Dandaragan in the south to Geraldton in the north, and the inland farming towns of Coorow, Carnamah, Eneabba, Three Springs, Mingenew and Mullewa, the region comes to life and offers a range of nature trails and heritage-focused activities along the Wildflower Way and Midlands Route.



WILDFLOWER COUNTRY HIGHLIGHTS



Stay at wildflower haven Western Flora Caravan, Camping & Tourist Park



Find the rare Wreath Leschenaultia Flower at Pindar



See blankets of everlastings in Coalseam Conservation Park



Stargaze the dark skies of Astrotowns found in Wildflower country



Hike a variety of trails in the region



Camp amongst the flowers in Coalseam Conservation Park



Explore the beauty and wildflowers surrounding Depot Hill



4WD around Lake Logue near Eneabba and spot native wildlife



Enjoy a picnic and sunset on Mingenew Hill



Learn about historical buildings on the Monsignor Hawes Heritage Trail

TOP 3 TRAILS



Mullewa Wildflower Trail - 2.7 km Coorow Community Farm Trail - 1 km Coalseam Conservation Park - 3.2 km our FREE Wildflowe





Best time to visit:





ASK A LOCAL

Dandaragan & Badgingarra

- Dandaragan Rd
- dandaragan.wa.gov.au

- Coorow Visitor Information **Q** Cnr. Main & Bristol Sts,
- +61 8 9952 1266
- coorow.wa.gov.au

- 33-37 Macpherson St, Carnamah WA 6517
 +61 8 9951 7000
 carnamah.wa.gov.au

Three Springs (open Jul - Oct)

- 132 Railway Rd, Three Springs WA 6519 +61 8 9954 1001

DANDARAGAN

The Dandaragan area is home to lush pastures and plentiful crops produced from fertile farming land, meaning that the area is home to an abundance of flora and fauna. In fact, the name "Dandaragan" is of Indigenous origin, and is believed to mean "good kangaroo country". Dandaragan has a beautiful wildflower viewing area with most species flowering in late winter and spring.

THE DANDARAGAN WAY

A scenic drive from Regan's Ford through Dandaragan to Badgingarra, offers views of creeks, rolling hills, historic buildings, marri trees and flocks of white corellas and cockatoos.

ST ANNE'S CHURCH

This charming Anglican Church, constructed between 1885 and 1887 is made from local soap stone from Kayanaba, a nearby property, and features an interesting gothic arch at its entry.

WOLBA WOLBA (AGGIE'S COTTAGE)

Situated on the Badgingarra Road, 7km from Dandaragan, this brick and stone cottage was erected in 1871 and is still used today by local craft and historical groups. The cottage is neighboured by a fresh water lake, which is home to a variety of water birds.

BADGINGARRA

Badgingarra is situated north of Dandaragan at the edge of the Badgingarra National Park. Renowned for its diverse bushland, the area comes to life during late winter and spring when wildflowers bloom.

JINGEMIA CAVE AT WATHEROO NATIONAL PARK

It is believed that Jingemia translates to "Devils Hole" and once you locate it within Watheroo National Park - you will understand why! The cave almost looks like a sinkhole and is easy to view from the picnic shelter area located next to the cave's opening. It is a short grade 3 walk from the car park to the cave. Entry to the cave is not permitted due to the very steep climb in and out.

BADGINGARRA NATURE TRAIL

The 3.5km Badgingarra Nature Trail departs from and returns to the Badgingarra Road House on the Brand Highway. This two-hour walk is incredible in spring, when the bushland is bursting with colour.

MARVEL AT LESUEUR NATIONAL PARK

Covering almost 27, 000 hectares, Lesueur National Park is renowned for its conservation, picturesque landscape and incredible biodiversity. Flora found within the park includes, acacias, hibbertias, leschenaultias, orchids, and kangaroo paws (including the rare black kangaroo paw). Flora flourishes in the months of spring, with beautiful wildflowers emerging from the heath. The Honey Possum is found only in the Kwongan area, in particular the Lesueur National Park. Karda Reserve is the perfect spot to set up camp and explore Lesueur National Park and surrounding parks. Other rare wildlife includes a variety of lizards, snakes, frogs & mammals. The Lesueur Scenic Drive is the most comprehensive way in which to explore the Park, as this passes the most picturesque areas, and is scattered with regular lay-bys allowing breaks to stop and take in the breathtaking scenery.

VERN WESTBROOK WALK

This 1.5km heritage and wildflower walk is situated 3.5km off the Brand Highway on North West Road, between the original Badgingarra town site and the town centre. In this area of unique biodiversity, learn about the 70 million year old history of the Yallalie Meteorite Impact Zone.

IAIN WILSON NATURE TRAIL

This 1.5km trail lies within the protected Badgingarra National Park and features many species of wildflowers including Badgingarra's emblem, the black kangaroo paw. It is also home to numerous reptiles, emus, kangaroos and a variety of birds including bustards and wedge-tailed eagles.



ENEABBA

The Eneabba sandplain is a world renowned biodiversity hotspot, supporting native vegetation known as Kwongan - the Aboriginal word for low, hard scrub and heathland. Kwongan of the Eneabba region is extremely diverse and includes many species of flora.

WALK THE WILDFLOWERS OF WESTERN FLORA

Western Flora Caravan, Camping & Tourist Park is an ideal place to base yourself when visiting for the wildflowers. It has a great number of individual species growing on the property, which can be explored via the walking trails. With plenty of space for the kids to play, and with kangaroos as neighbours, this is the ideal bush setting from which to explore wildflowers.

TATHRA NATIONAL PARK

Located north-east of Eneabba this National Park is striking during the wildflower season. During spring, the Park is full of bush flowers and kangaroo paws.

BEEKEEPERS RESERVE

Located about 20km north of Eneabba, to the west of the Brand Highway, Beekeepers Reserve is an area in which a great variety of wildflowers bloom during peak season.


SLEEP UNDER THE STARS AT LAKE INDOON

Lake Indoon is the perfect spot to set up camp after a day of exploring. Enjoy a day on the water before taking advantage of the free campsite and spending a night under the stars (camping area includes BBQ facilities, fresh water and ablution facilities).

FOUR WHEEL DRIVE LAKE LOGUE

Lake Loque is a large seasonal freshwater lake. The 35km track is suitable for 4WD vehicles only and provides a variety of conditions, from knee-deep sand to mud flats to rocky ridges. Animal and bird life are abundant.





COOROW

Coorow is a charming, inland farming town with a strong agricultural history - the first settlers raised sheep and horses in the area. Remnants of the area's farming history are still evident today amid beautiful gardens.

STARGAZING AT **TOUCHE ROAD LAKES**


Touche Road is a local gravel road where you can access a variety of outlooks across salt lakes. If you travel 8kms from town along Touche Road, you'll come across the lake system. From this point, there are various locations along the road. In winter, water reflects the beautiful Milky Way. In summer, the salt basins create a stark landscape framed by the night sky. There are remains of old fences across some of the lakes which make an interesting addition to images.

COOROW FARM & THE BART MAILEY MEMORIAL TRAIL

Take a walk along the Bart Mailey Memorial Walk Trail (1.2km) to the historic Coorow Farm whilst enjoying the stunning array of everlastings, pink fairy orchids and a range of other wildflowers. Alternatively, the Coorow Farm also offers a picturesque wildflower drive.

ALEXANDER MORRISON NATIONAL PARK

Located on the Central West Coast Sandplain, 50km west of Coorow, Alexander Morrison National Park is home to beautiful wildflower displays, particularly from August to October. The Park consists of low scrub on undulating sandplain hills, interspersed with small streams and tall eucalypts.



CARNAMAH

The Carnamah area is one of the richest parts of the state for flowering plants, which burst into colour during the annual wildflower season from late July until October.

HISTORIC CARNAMAH

The Carnamah Historical Museum is located in an historic stone building, please visit their website for opening hours. Other historic buildings in Carnamah include the St Andrews Church (designed by Monsignor John Hawes), the Bank (now converted to an art gallery) and the Uniting Church (now converted to a café which is open during wildflower season).

WANDER MACPHERSON STREET

Take a stroll along Macpherson Street and learn about the town's history. Continue along the Walk Trail to Macpherson

Homestead (built in the 1860s). Stop by to see the exterior of the restored homestead and its ruinous buildings. The front verandah offers a picturesque view of the Carnamah town site and surrounding farmland. The local community welcomes you to use telescopes and binoculars and enjoy an evening of stargazing here.

STARS AND SUNSETS AT SALT LAKES

Walk from the centre of town up to the scenic Lakes Lookout (found 1km out of town on Carnamah-Eneabba Road) where you can peer out over the Yarra Yarra Lake System. Time your visit at sunset to watch the colours of the lake change. Depending on the season you might see salty pink lakes in summer, to the deep blue lakes in winter. A picnic shelter is located at the lakes lookout. As an alternative to the lookout, visitors can also access Yarra Yarra Lake via a good gravel road, approximately 16km off the Carnamah-Eneabba Road.

During Spring, Yarra Yarra is a great place to stargaze. Much is visible with the naked eye and also a great time to get out your telescope.

LAKE INDOON

12km West of Carnamah, Lake Indoon is a popular destination for campers.

WORLD'S BIGGEST TRACTOR

Carnamah is home to the World's Biggest Tractor, standing at 11.5 metres high and 16 metres long, you won't want to miss this awesome attraction. The tractor is a five-times replica of the Chamberlain 40K. which was the first tractor manufactured in Western Australia in 1949.

THREE SPRINGS

Located 20km north-west of Carnamah, Three Springs is a quaint country town decorated by beautiful wildflowers during late winter and spring.

DRIVE & WALK THE WILDFLOWERS

Take a drive from Robinson Road to Arrowsmith River Crossing in late July -October and witness a spectacular display of blooming wildflowers. Visitors can gain an insight into the history of the Three Springs area and see some of the region's magnificent wildflowers in season by taking a stroll along the Heritage Walk.

VISIT THE WORLD'S LARGEST TALC MINE

Take in the 360 degree panoramic view at the Talc Mine Lookout, located 10km east of Three Springs. This is the largest Talc mine in the world, with an annual production of 100,000 tonnes.

ARRINO GARDENS

Learn about native plants and "bush tucker" at the Arrino Gardens, located 20km north of Three Springs. The garden is scattered with informative panels focusing on the history of the town site and significance of the native plants in the garden.

PINK LAKES

Just outside of town, you'll find a series of lakes that turn varying shades of pink during the spring. The most accessible is just south of town along the Midlands Road.





MINGENEW

Mingenew is located in the heart of Wildflower Country with blankets of stunning everlastings and various orchid varieties. Close to Coalseam Conservation Park, the town is nestled amongst stunning natural landscapes and is known for its friendly locals.

COALSEAM CONSERVATION PARK

Located between Mingenew and Mullewa, Coalseam Conservation Park is arguably Western Australia's holy grail for wildflower lovers. Many different species transform the park into a carpet of colour in springtime showcasing the state's high diversity. Magnificent views are offered from the Irwin lookout and marine fossils are to be found embedded in the banks of the Irwin River below. All year round Coalseam Conservation Park provides a wealth of insight into the rich geological history of the region. Note: Please keep to marked trails to preserve the flowers for the future.

THE PLATEAU LOOP AT COALSEAM

The 3.2km Plateau Loop trail starts at Miners Picnic area. Pink, white and yellow Everlastings spread out on either side of this trail as it crosses the Irwin River and takes you through a rare eucalypt woodland to the plateau ridge where you can enjoy sweeping valley views.

CAMP AMONG THE FLOWERS

Pitch a tent at the popular Miners campsite in Coalseam Conservation Park - but be prepared for crowds during weekends and in the wildflower season. A limit of a threenight stay is imposed from July - October. Overflow camping is available for tents at Breakaway. Other RV friendly sites close to Mingenew include Enanty Barn and Yandanooka Hall.

MINGENEW HILL

Located in town, Mingenew Hill is the ideal place for holiday makers to have a rest and view the stunning landscape from high above, for as far as the eye can see. Wander or drive over the railway line on Mingenew - Mullewa Road. It's perfect for wildflowers, picnics and shutterbugs alike! At the bottom of the hill is Drovers Rest - a great spot to take a break and discover Mingenew's rich droving heritage.

SUNSET ON MINGENEW HILL

Enjoy endless views across Mingenew's beautiful breakaway country while

overlooking a carpet of blooming wildflowers below. 'The Hill' is the perfect spot for a picnic lunch or a champagne sunset, the perfect finish after a day of exploring wildflowers.

DEPOT HILL

Just 12km northwest of Mingenew is Depot Hill Reserve which was used as a rifle range during World War II. Today it is enjoyed by locals and visitors alike overlooking the Irwin River. A meandering pathway on Depot Hill will give you unparalleled access to a rich, rare and colourful assortment of wildflower species. Grab lunch from the Mingenew Bakery, take a blanket and a camera and head off to discover one of Western Australia's true wildflower hotspots.

YELLOW FLOWERS AND SHINING STARS OF YANDANOOKA

Yandanooka is a tiny town located between Three Springs and Mingenew on the Midlands Road. Its name is of Aboriginal origin and thought to mean "plenty of hilly country in sight". During Wildflower season, we agree! With good winter rains Yandanooka is often blanketed in yellow everlasting carpets. RV friendly camp sites are available at Yandanooka Hall. Yandanooka is also a perfect location from which to enjoy stunning clear night skies.

MULLEWA

Mullewa is one of the northern gateways to Wildflower Country and has long been known for the stunning displays of everlastings and flowering shrubs along roadsides and in surrounding nature reserves of the district. Two of the five walk trails in Mullewa are dedicated to wildflowers and are located on the outskirts of the town centre.

DRIVE THE WILDFLOWER LOOPS

The Northern Loop and The Southern Circuit take in Mullewa's natural beauty, outlying areas and unique historical and geographical features. The trails include special wildflower locations such as Coalseam Conservation Park and the fascinating Bindoo Hill, a glacial moraine where ice smoothed rocks dropped as the face of the glacier melted around 225 million years ago. Each site features a creative rusty steel sculpture with an interpretive panel to explain the main story associated with the place. A number have picnic tables and fire-rings, and all roads can be driven in standard 2WD vehicles (with care on unsealed sections).

MULLEWA BUSHLAND TRAIL

A 2.3km loop, the trail starts and finishes at the Mullewa Scenic Lookout, or can be accessed from the Information Bay on Gray Street. Interpretation signage focuses on natural heritage and indigenous culture. Mullewa Wildflower Show The Mullewa Wildflower Show is held in late August/ early September and brings the best of the bush to the town with all that is flowering in the region, including wreath flowers, daisies, hakeas, grevilleas, orchids, eremophilas, wattles and many other local species.

MONSIGNOR HAWES HERITAGE TRAIL

Celebrating the enormous contribution architect-priest John Hawes made to the region, the Monsignor Hawes Heritage Trail showcases a variety of buildings of his design and other sites significant to his life. Taking seven years to build, The Church of Our Lady of Mount Carmel and St Peter and St Paul is a fantastic example of his work with the Priest House located next to the church.



WREATH FLOWERS OF PINDAR

Drive 30kms east of Mullewa to the little township of Pindar where you can spot the rare and exquisite Wreath Leschenaultia flower. Once at Pindar, you drive 10kms north on the Pindar-Berringarra Road (unsealed), the flowers are located on

the shoulders of the road. Made from dozens of flowers with frilled petals of red, white and pink, be sure to pull over off the road (but not onto the flowers) to ensure road safety. These beautiful flowers bloom between August and October, with September often being their optimal month.





EVERLASTINGS TRAIL

STAY FOR 3-4 DAYS ☐ JULY TO OCTOBER

DAY 1

COOROW TO MINGENEW

Coorow is a charming inland farming town that hosts beautiful displays of everlastings and other wildflower species like the Pink Fairy Orchid. Enjoy the 1.2km Bart Mailey Memorial Walk Trail, or if you're not keen on walking? Take the scenic drive at Coorow Farm.

Heading through Carnamah keep your eyes peeled for the endangered Carnamah Bell that is only found within a 100km radius of the town. The surrounding farmlands put on a show of everlastings for you to admire on your way through. Feeling peckish? Stop in at One L of a Good Feed for lunch (Wed-Sun).

Three Springs' floral emblem is the Eucalyptus Rose Mallee, a rare species that bloom on the hospital grounds, Federation Park and along Sweetman Road. Spot this rare treat while on your everlasting hunt.

Mingenew is the true heart and soul of wildflower country where you will find yourself surrounded by spectacular breakaway country, with landscapes covered with blankets of canola set against impossibly blue skies and rich red earth. Here take the 3.2km Plateau Loop Trail through carpets of pink, white and yellow everlasting flowers.

Overnight: Mingenew

DAY 2

MINGENEW TO MULLEWA

In the morning take a little side guest to Depot Hill. The Depot Hill Reserve offers stunning views across Mingenew's breakaway country while overlooking carpets of blooming wildflowers below. It is the perfect spot to stop and enjoy a picnic with a view.

Travelling north between Mingenew and Mullewa is a wildflower 'must-do' - the Coalseam Conservation Park. The park is a hot spot for everlasting carpets with stunning white, pink and yellow everlastings as far as the eye can see. A notable trail during wildflower season is the 3.2km Plateau Loop Trail, showcasing the abundant flora, fauna, and geology of the park.

In Mullewa explore the Everlasting Cultural Trails, rich with blooming flora and history. When entering, look along the highway for bush flowers and orange Daviesia (the bacon and egg flower). East of Mullewa is Pindar where the rare wreath flowers are located along the roadside and Canna where orchids and everlasting fields bloom. West of Mullewa is Tenindewa where yellow gentlemen's buttons and everlastings grow wild.

Overnight: Mullewa

DAY 3

MULLEWA TO KALBARRI

Continuing northwest of Mullewa, you will find yourself within the Chapman Valley, known for its fertile soils and beautiful landscapes. Take any of the scenic drives through fields of everlastings and springtime wildflowers that bloom in colours of pink, blue and white. Notably one of the best drives is between Nanson and Yuna. If travelling on the weekend, stop into Nanson and visit the Burnt Barrel for a gourmet outback barbecue and handcrafted beer.

Stopping through Northampton, one of Western Australia's oldest settlements outside of Perth, you can discover the town's rich history and wildflowers. The Chiverton House Museum often has a display of blooming everlastings encompassing the house, or the Northampton Botanic Line walking trail will have Melaleuca, Acacia, Grevillea, Verticordia and everlasting wildflowers.

Continue out to the coast towards Kalbarri where you should stop at Northampton's Elephant Lookout for wild orchids. Closer to Kalbarri you will pass the iconic Hutt Lagoon (Pink Lake) which is a nature lovers must, and an awesome photo opportunity.

Kalbarri National Park is home to breathtaking coastal cliffs and deep river gorges. The National Park has roughly 800 species of native flora, many of which are endemic, including the coveted Kalbarri spider orchid. Don't forget the Coastal Cliffs, where the walkways and trails are lit up with colour - obtain a thorough wildflower map and guide from the local Visitor Centre.

Overnight: Kalbarri





GERALDTON & SURROUNDS

Geraldton, the only city in the Coral Coast, is rich with culture and history, which complement its laidback coastal atmosphere, beaches and sunny climate. A short drive south lies the historic town of Greenough and nearby Ellendale Pool, a picturesque natural waterhole along the Greenough River.

Inland is Chapman Valley, with its rolling hills, scenic drives, wildflowers and a micro brewery, and Mullewa, situated in the heart of wildflower country and rich with heritage. To the west lies the Houtman Abrolhos Islands, a pristine archipelago brimming with beauty, marine adventures and history.





GERALDTON & SURROUNDS HIGHLIGHTS



Marvel at the Houtman Abrolhos Islands on a scenic flight, day trip, or live-aboard cruise



Enjoy Chapman Valley for a mountain bike ride, wildflowers, walk trail, or the fishing park



Relax at Ellendale Pool overnight or picnic for the day



Base yourself in Geraldton to explore wildflower hotspots



Visit the historical village of Greenough



Discover maritime history at the HMAS Sydney II Memorial and at the Museum of Geraldton



Find the Horizon Ball sculpture on Beresford Foreshore, picture perfect at sunset



See artworks from local Aboriginal artists from Yamatji Country



Shop for coloured pearls from the Abrolhos Islands pearl farms



Delve into Geraldton's vibrant food and beverage hot spots

TOP 3 TRAILS



Yamaji Drive Trail - 195 km

Chapman River Regional Park Nature Trail - 11 km

Greenough River Nature Walk - 17 km





Best time to visit Geraldton:

Best time to visit the Abrolhos Islands: March-October



Distance from Perth to Geraldton: 4.5 hrs or 413 km






ASK A LOCAL

Geraldton Visitor Centre

+61 8 9956 6670 | info@visitgeraldton.com.au | visitgeraldton.com.au



GERALDTON

The city of Geraldton has established itself as a trendy and diverse seaside destination with vibrant cafes, great food, street art and festivals, coloured pearls and boutique jewellery, and indigenous culture and art trails.

WATERSPORTS

Geraldton's coastline offers an array of water based activities, including swimming, snorkelling, diving, surfing, windsurfing, kitesurfing and stand-up paddleboarding. The central Town Beach is great for families with BBQs, free WiFi, picnic tables, a playground and a great waterpark for the kids as well as a Youth Precinct, and during the warmer months there are opportunities for fly boarding, jet skiing, wake skiing and tubing. Consistent summer winds have made Geraldton one of the world's top locations for windsurfing and kitesurfing. with Point Moore, Sunset Beach, St Georges Beach and Coronation Beach providing excellent conditions from October to April. During winter, Back Beach has ideal

surfing conditions for beginners, while Sunset Beach, Greenough and Flat Rocks are popular for the more experienced with bigger swell. Coronation Beach, or 'Coros', is particularly popular for water sports with awesome fishing, windsurfing, swimming and kiteboarding opportunities alongside camping and BBQ facilities (nightly fee applies).

YAMAJI STORY

Immerse yourself in indigenous culture on the 195km Yamaji Drive Trail, featuring 14 sites of significance to the local Yamatji Aboriginal people of the Geraldton, Greenough and Mullewa areas. Brochures for the self-drive trail can be picked up from the Geraldton Visitor Centre.

YAMAJI ART CENTRE

The Yamaji Art Centre in the city centre is an Aboriginal owned and operated gallery providing professional services to support and develop Aboriginal artists living in the lower Murchison region of Yamatji country. The centre focuses on sustaining cultural maintenance and arts practice while creating economic benefit.

HMAS SYDNEY II MEMORIAL

A visit to the poignant HMAS Sydney II Memorial is a must. Commemorating the 645 Australian crew who lost their lives aboard the HMAS Sydney II during a WWII naval battle in 1941, the memorial comprises five symbolic elements: the Central Memorial structure, including the Dome of Souls: the Wall of Remembrance: the Wailing Woman; the Stele; and the Pool of Remembrance. Volunteer run tours commence daily at 10:30am (donations welcome). Complete the story of the HMAS Sydney II at the

Museum of Geraldton, open daily from 9:30am - 3pm (excluding public holidays). A short 3D film screening takes you 2500m beneath the sea to where the HMAS Sydney II and HSK Kormoran lie resting on the ocean floor.

MUSEUM OF GERALDTON

The Museum celebrates the rich heritage of the land, sea and people of the Greater Geraldton area. Discover riches from four Dutch shipwrecks - Batavia, Gilt Dragon, Zuytdorp and Zeewijk, in the Shipwrecks Gallery, and delve into the region's natural and social history in the Mid West Gallery.





THE MONSIGNOR HAWES HERITAGE CENTRE & ST FRANCIS XAVIER CATHEDRAL

The Monsignor Hawes Heritage Centre and St Francis Xavier Cathedral provide insight into the life and work of Monsignor John Hawes. The centre's interactive video display, imagery and diverse collection

of artefacts complement guided tours of the Cathedral next door, which run on Mondays, Wednesdays and Sundays at 2:30pm and on Fridays at 4pm. The Cathedral is part of the Monsignor Hawes Heritage Trail.



Pick up a Public Art Trail Map from the Geraldton Visitor Centre and set off on a self-guided tour around the city to discover colourful street art, local galleries, art installations like the Ilgarijiri (emu eggs sculpture), and decorated walls, paths and bollards. Check out Horizon, a giant glass sphere at the Beresford Foreshore, and don't forget to visit the Geraldton Regional Art Gallery, housed in the heritage listed, turn of the century Town Hall building. Open daily (excluding public holidays), check their website for opening hours. Whether it's an art and jewellery exhibit, weekend markets, music or comedy festival, or visiting museums and galleries, Geraldton always has something happening. Check the Visit Geraldton website for what's on.

EAT STREET & SHOPPING

Dine in diversity - from freshly caught seafood to Middle Eastern flavours with a twist to rooftop and gin bars and the best locally made coffee and baked goods in town, Geraldton's food and beverage scene is constantly evolving and a top reason to visit. Your visit isn't complete until you've tried fresh, locally caught Western Rock Lobster (crayfish), and it doesn't get much

fresher than in Geraldton's Fishermen's Wharf. Join a local operator on a pot-pulling tour, buy seafood directly off the back of fishing boats from Brolos Fresh or enjoy lunch at Barnacles on the Wharf or at Skeetas Restaurant. Don't forget to visit one of the pearl jewellers to purchase a unique, coloured Abrolhos Island pearl and learn about the Abrolhos pearling industry. The stores offer a range of pieces and pearl shades, including the stunning black pearl.

WONDERFUL WILDFLOWERS

Visitors travel from far and wide to base themselves in Geraldton each year for wildflower season (July to October). From the Chapman River Regional Park to the Moresby Ranges, Mullewa and Coalseam Conservation Park, there are hundreds of wildflower species to be discovered, including everlastings, pom-poms, wreath flowers, orchids and Geraldton wax. Speak to the Visitor Centre for updates on what's blooming during the season.



ABROLHOS ISLANDS

The Houtman Abrolhos Islands National Park encompasses a low-lying chain of 122 islands split into three groups: Wallabi, Easter and Pelsaert. Often described as the Galapagos of the Indian Ocean, there are few places in Australia with more biodiversity. and the Islands are recognised as a Hope Spot by ocean conservation organisation Mission Blue. Nature enthusiasts flock to the islands for fishing, bird watching, snorkelling and diving. Explore the islands by air or sea - scenic flights (from Geraldton or Kalbarri) provide the opportunity to admire the coral reefs and island formations from above, or on a live-aboard experience.

WITNESS THE SHIPWRECK COAST

There are currently 19 shipwrecks recorded off the Abrolhos Islands and another 31 lie waiting, yet to be discovered. Morning Reef is where the infamous Batavia was wrecked in 1629. Experienced divers can explore the Batavia shipwreck dependent on weather conditions.

WILDLIFE & MARINE LIFE

The islands are an important breeding ground for 35 species of sea birds, including the lesser noddy and crested terns. They are also home to another 19 species of land and shore birds, including the rare painted button quail found nowhere else, and the majestic white breasted sea eagle. Note: please keep to tracks, stay quiet and move slowly around bird colonies. Staying at least 50 metres away will help to protect young chicks and nesting birds. Found on some of the islands is the cute Tammar Wallaby. Slightly larger than the famous Quokka, these marsupials have learned to adapt to their very remote island habitat and drink seawater where no fresh water is available! The Islands are also the northernmost breeding ground of Australian sea lions. Once abundant, sea lions are now classified as 'endangered' in Australia. Keep an eye out for these cute creatures on the sandy beaches throughout the Abrolhos and at Geraldton's Foreshore groyne. Note: sea lions are wild animals. Stay safe and enjoy them from a distance.

FISHING

The waters surrounding the Abrolhos Islands are home to some of the ocean's most prized eating fish, such as baldchin groper, dhufish, snapper, coral trout and emperor fish. Fishermen often also catch octopus, scallops and the sought after Western Rock Lobster. Note: check fishing regulations and exclusion zones before visiting, or join a local fishing tour.

GREENOUGH

A once thriving pioneer community in the 19th century, Greenough is today a charming settlement with significant history, restored heritage buildings, a scenic river and the iconic leaning trees.

CENTRAL GREENOUGH HISTORIC SETTLEMENT

Take a self-guided walk through the beautifully restored stone character buildings of the Greenough Historic Settlement and visit the Walkaway Station Museum, complete with refurbished locomotive and carriage (all open daily, entry fee applies). Enjoy a coffee or a bite to eat at the historic cafe.

GREENOUGH MUSEUM AND GARDENS

Just north of Central Greenough, the Greenough Museum is located in a beautifully restored two-storey homestead built between 1862- 1880 for John Maley. Known locally as the King of the Flats, Maley was a miller, storekeeper, hotel proprietor, entrepreneur and father of 14 children. His wife, Elizabeth, was daughter to the first German migrants to Western Australia. Open daily, the Museum examines the social life of the Greenough Flats from Aboriginal time until today. View historic trees and wander the community veggie garden. Fact sheets are available in English, German, Dutch, French, Italian, Chinese and Korean.





THE ICONIC LEANING TREES

Buffeted by prevailing southerly winds, the leaning trees of Greenough (eucalyptus camaldulensis, or red river gum) are an iconic sight for travellers. Only on the windswept Greenough flats do these trees develop their distinctive leaning shape. A purpose-built parking area is located 21km south of Greenough for travellers to safely stop and take photographs.

ELLENDALE POOL

This scenic waterhole is located 45km south east of Geraldton. On your way there visit the Walkaway Station Museum, featuring an extensive collection of railway artefacts (check opening times with the Geraldton Visitor Centre). Make your way past impressive wind turbines before arriving at Ellendale Pool, where you'll be surrounded by giant gum trees and a rocky gorge. Ellendale Pool is part of the Yamatji Drive Trail and features interpretive signage celebrating the importance of the pool to Aboriginal and European history. Public facilities and barbecues are provided, camping permitted for a fee.

GREENOUGH WILDLIFE & BIRD PARK

Located 30km south of Geraldton, the Greenough Wildlife & Bird Park offers visitors the chance to feed a kangaroo, hold a friendly lizard and meet dingos. You might even be able to watch Douglas the crocodile eat his lunch (check their Facebook for feeding days and times). The privately owned park has been rescuing and rehabilitating Australian wildlife for over 30 years. Open daily except Wednesdays.

CHAPMAN VALLEY

20 minutes north-east of Geraldton, the scenic Chapman Valley is home to beautiful rolling hills, scenic drives through farmland and a range of local attractions, such as an outback brewery and BBQ restaurant, lavender farm, rum distillery, aquaculture fishing ventures and more.

THE ANCIENT MORESBY RANGE

The Moresby Range, formed some 50 million years ago, is an ancient exposed seabed for fossil deposits, which can be found in various places in the Range. View the ancient landscape from Mills Lookout and Wokatherra Hill. Explore the Range's wildflowers near Naraling Hall, Old Nolba Stock Route and Wandana Reserve, and discover seasonal blooms such as dampiera, grevillea, hibbertia and melalueca.

FOOD AND FARMS

Explore Greenough and Chapman Valley for an ideal day of eating, drinking and exploring. Taste delicious local beer and enjoy a Kansasstyle BBQ at the Burnt Barrel Outback Brewbg (open year-round, Friday to Sunday). Immerse yourself in history at the Chapman Valley Museum (check opening hours and seasonality at Geraldton Visitor Centre).

FISH, FISH AND FISH

Fish your heart out for an hour or a day at the catch-and-release Chapman Valley Fishing Park. Gear is supplied and refreshments are available, with plenty of landscaped picnic and BBQ areas.

MOUNTAIN BIKE THROUGH NATURE

The Chapman River Nature Trail at Nanson provides a habitat for the endangered Ringtail Possum and Carnaby Black Cockatoo. Along the path you'll see nesting boxes for birds, along with trail markers and interpretive signage.



WILDLIFE TIP

Helpline on (08) 9474 9055 or FAWNA on 0438 526 660. Note the location,



ITINERARY

GERALDTON FOUR DAY ADVENTURE

STAY FOR 3-4 DAYS



DAY 1

PERTH TO GERALDTON

Fly or Drive to Geraldton

Fly: Book your flight to Geraldton and arrange a hire car. **Avis** has offices at **Geraldton Airport.** Depart Perth Airport with Qantas or Nexus Airlines and collect your hire car on arrival.

Drive: Head north either along the Brand Highway or picturesque Indian Ocean Drive, this journey takes you through the coastal towns of Cervantes, Jurien Bay, Green Head, Leeman, and Dongara-Port Denison where there is plenty to discover. Just 20 minutes south of Geraldton you will discover Greenough's historic charm and can visit the picturesque Ellendale Pool. The iconic leaning trees of Greenough are a must-see when in the region, located approximately two kilometres north of the Greenough Historic Settlement.

Once in Geraldton start with a drive and walk around the Geraldton Marina and foreshore to enjoy stunning panoramic ocean views. Grab a breakfast snack and coffee at one of the local coffee spots along the foreshore.

The Geraldton region is rich in Aboriginal culture. Visit the Yamaji Art Centre to learn how this gallery supports Aboriginal artists living in Yamatji Country. Providing a great opportunity to support the community and purchase a beautiful, authentic art piece for your home. Explore the Yamaji Drive Trail to 14 significant sites, with maps available at the Geraldton Visitor Centre.

Enjoy lunch at **Flow Café**, followed by a short walk to Marine Terrace where you'll be able to view the city's amazing street art.

YAMAJI ART CENTRE

Visit the Museum of Geraldton, a state-ofthe-art facility and learn about the region's rich maritime, natural and cultural history, and the fascinating yet brutal Batavia story, a 'must' before your Abrolhos Island trip. See the inspiring HMAS Sydney II Memorial at sunset, built to honour the lost sailors of the HMAS Sydney maritime disaster in 1941.

Enjoy a delicious meal and views by the water with dinner at **Skeetas Restaurant**. **Overnight:** Geraldton

DAY 2

EXPLORE GERALDTON AND SURROUNDS BY AIR AND FLIPPER

Take a scenic flight with **Kalbarri Scenic Flights** or **Shine Aviation** to the Abrolhos
Islands or head further north to the
picturesque **Kalbarri region** including the



fabulous **Pink Lake**, so make sure to have your camera ready.

The Abrolhos Island full-day adventure will land you on this uninhabited island to snorkel amongst coral and fish, view the bird life or even see if you can spot a local Tammar Wallaby (relatives to the iconic Rottnest Island Quokkas) and the resident Australian Sea Lions. Enjoy a picnic lunch on one of the full-day adventures. Other tour options are available if you want to pair the Abrolhos Islands with the Pink Lake



all in one day. Or if you have more time to enjoy this marine wonderland book a live aboard experience with **Eco Abrolhos**.

Finish the day watching a beautiful Western Australian sunset at the **Old Man & The Sea** rooftop bar, or sipping on award winning gin and rum at **30 Knots Spirits**.

Overnight: Geraldton

DAY 3

EXPLORE GERALDTON

Wake up and enjoy a private fishing charter with Apache Charters or Pelican Charters. Or if you've had enough of the water for now, stay dry and shop for your holiday memento at Latitude Jewellers or Chimere Pearls showcasing the amazing Abrolhos Pearls.

Take some time to explore the beaches and landscapes surrounding Geraldton, such as **Point Moore** to see the tallest 'metal' lighthouse in Australia.

Want to experience the heart of Geraldton

with a local guide? Jump on tour with **Midwest Adventure Tours** and journey to unique and local attractions with a local and experienced guide.

Make your way up to Geraldton's premier spot for honouring the fallen in the World War II battle off the Western Australian coast, **HMAS Sydney II Memorial** for a magic sunset.

DAY 4

EXPLORE GERALDTON

Start your day with a seasonal pot pulling and harbour cruise. **Eco Abrolhos** will take you around Geraldton's harbour sharing insights into the lobster industry with pot pulling demonstrations.

More water action can be had with **Ultimate Watersports**, where you can hire an extensive range of water equipment from jet skis to SUP boards and so much more. Coronation Beach is a must-visit for windsurfers as it is considered to be one of the finest windsurfing locations in the world.

Explore the Monsignor Hawes Heritage Centre which provides an insight into the life and work of Monsignor John Hawes, priest and architect. The Byzantine style **St Francis Xavier Cathedral** is one of his greatest masterpieces (beautifully lit at night).

Flight: Depart from Geraldton to Perth on the afternoon flight.





Hospitality Geraldton, SureStay Collection by Best Western

"We ARE Hospitality!" Let us look after you with FREE continental breakfast too!

The Hospitality Geraldton team look forward to welcoming you to affordable, spacious air-conditioned comfort and invite you to enjoy their extra special hospitality and the host of facilities on offer.

- · Queen plus single bed motel rooms, executive king and family rooms
- 2 & 3 bedroom self-catering apartments Daily motel room service
- Mini-Bar & fridge Guest toiletries Tea, coffee and biscuits Pool & BBQ area
- · Complimentary continental breakfast daily (including freshly baked pancakes) for motel room bookings
- · Locally renowned restaurant and cocktail bar (The Emerald Room) - open daily for breakfast and dinner
- · Room service · Free Wi-Fi · Free guest laundry
- Foxtel (including sport)
- Central and convenient location in attractive surrounds



169 Cathedral Ave, Geraldton (08) 9921 1422 **BOOK DIRECT** AND SAVE!







Geraldton's best waterfront dining experience

3/219 Foreshore Drive, Geraldton Tel: 08 9964 1619

skeetas.com.au

Get your hands on the best 4WD magazine out there!



Subscribe today for only \$42 (Four issues per year delivered to your mailbox)

western4wdriver.com.au





Accommodation, Tavern-Bar-Bistro, **Drive-Thru Coffee & Bottlemart**

Spacious hotel rooms and friendly hospitality at Tarcoola Tavern-Bar-Bistro, outdoor beer garden, play area, drive-thru coffee & Bottlemart. Just 3.5km to Geraldton CBD and 300m to Tarcoola Beach.

८ (08) 9964 4777 ☑ reception@gminn.com.au geraldtonmotorinn.com.au 113 Brand Hwy, Mount Tarcoola WA 6530



30 KNOTS DISTILLERY

Crafted in small batches and windy conditions 30 Knots Spirits are best enjoyed over lengthy stories and cheeky banter. Visit Geraldton's first on-premises distillery and take home a bottle of vour fav!

166 Chapman Road, Beresford Instagram/Facebook: @30knotsdistillery www.30knotsspirits.com













DISCOVER GERALDTON & KALBARRI FROM ABOVE

Fly from Geraldton or Kalbarri to the Abrolhos Islands, Monkey Mia, Pink Lake and the River Gorges with your own window seat!

> Book your flight today and let the wonders of Geraldton and Kalbarri take your breath away



geraldtonscenicflights.com.au

+61 8 9923 3434

@GeraldtonScenicFlights

@geraldtonscenicflights

@nationwestaviation







kalbarriscenicflights.com.au

+61 8 9937 1130

@KalbarriScenicFlights@kalbarriscenicflights

@nationwestaviation

KALBARRI & SURROUNDS

Situated where the Murchison River meets the Indian Ocean, the town of Kalbarri is surrounded by the soaring inland and coastal gorges of the Kalbarri National Park and protected swimming bays like Blue Holes, superb walking trails, and over 1000 species of wildflowers.

To the south, the seaside towns of Port Gregory and Horrocks offer laidback beach getaways with great swimming, fishing, surfing and windsurfing. Don't forget to stop at Port Gregory's iconic Pink Lake (Hutt Lagoon). Inland of Horrocks is Northampton, one of Western Australia's oldest settlements, where you can experience Indigenous art, see heritage buildings and learn about the area's fascinating history.







Explore Kalbarri National Park's Nature's Window and Kalbarri Skywalk



Visit Port Gregory's Pink Lake on foot, via a scenic flight or buggy tour



Learn about one of the oldest settlements in Western Australia, Northampton



Walk the trails of Kalbarri's Coastal Cliffs



Soak up the pristine coastline on a quad bike tour along Wagoe Beach



Swim at Horrocks Beach and enjoy great fishing, surfing and windsurfing



Meet Kalbarri's resident pelicans each morning at 08:45 for their daily feeding



Snorkel at Blue Holes and see thriving marine life and reef at this natural aquarium



Discover wildflowers in Kalbarri National Park during July - October



Indulge in freshly caught seafood at Finlay's whilst sampling their own craft brews

TOP 3 TRAILS



The Loop - 9 km

Z-Bend River Trail - 2.6 km

Bigurda Trail - 8 km one way (16 km return)







RI NATIONAL F





NORTHAMPTON

Formally declared a town site in 1864, Northampton is one of Western Australia's oldest settlements outside of Perth. Known for its friendly country charm, Northampton's main street is lined with historic character buildings, and the town is surrounded by rich, golden agricultural lands. Be sure to visit the wonderful Rose Garden when travelling through this character-filled town.

9 LEGENDS - HOMETOWN HEROES

Here's a stop for die-hard footy fans – nine local AFL legends who made it big in the sport have been immortalised in life-size aluminium cut-outs on the main street of Northampton. Jamie and Patrick Cripps, Harry Taylor, Tarkyn and Andrew Lockyer, Daniel Chick, Paul Hasleby, Liam Anthony and Josh Kennedy are amongst the local footy heroes that have made the line up after having played for Northampton Football Club during their early years. Fans can then venture next door to the Miners Arms Hotel for a glass of 9 Legends Lager, available on tap, to round off the experience.

NORTHAMPTON RAILWAY PRECINCT

Explore the region's railway history, dating back to 1879, by venturing along the Gwalia

Railway Station Walk Trail past remnants of the station and rail, and informative signage. The Mary Street Railway Precinct, opened in 1913, houses the station office, carriages, platform, weighbridge and railway memorabilia.

THE NORTHAMPTON **BOTANIC LINE**

The Botanic Line is a bush-garden walking trail with plantings of melaleuca, grevillea, acacia, verticordia and everlasting wildflowers, grown from local native seed. Free to the public, the trail begins in Stephen Street and follows a path along the old railway tracks, past a replica of a rail sliding house and down the hill about 400 metres.

HAMPTON ROAD HERITAGE WALK

Visit the Northampton Visitor Centre, housed in the old Police Station building, and pick up a copy of the Hampton Road Heritage Walk brochure. The walk includes buildings such as Sacred Heart Convent, Our Lady in Ara Coeli Church and the Northampton Family Store, which has continued to operate as a drapery store since 1913. See Chiverton House Museum and the Northampton Motors and Machinery Restoration Shed, home to an impressive collection of vintage motors and machinery.

VISIT WOOLEEN STATION

200km north of Mullewa and east of Northampton is Wooleen Station, located on heritage listed wetlands and home to

an array of animals, birdlife and seasonal wildflowers. A 4WD is recommended, although still accessible by 2WD for those comfortable driving on gravel roads. It's perfect for those interested in ecology and the Australian outback way of life.



OUR LADY OF ARA COELI CHURCH, NORTHAMPTON

KALBARRI

The town of Kalbarri is neighboured by two distinctly different landscapes – ancient rust-red inland gorges to the east, and towering ocean cliffs moated by ocean waves to the west. The town offers a wealth of activities and attractions for people of all ages and interests, from swimming, fishing, cruising, surfing and hiking, to abseiling, quad biking, scenic flights and whale watching.

BLUE HOLES BEACH

Blue Holes is renowned for its exceptional snorkelling and thriving marine life. The area is a protected fish habitat, featuring sections of reef that are permanently submerged by the ocean (sub-tidal) as well as areas that are exposed at low tide (intertidal). Fishing at Blue Holes is banned, in order to preserve the unique environment.

CHINAMAN'S BEACH

Make the most of the clear, tranquil waters of Chinaman's Beach, near the mouth of the Murchison River. This swimming spot in the heart of town is popular with families thanks to its safe swimming conditions.

CATCH A WAVE AT JACQUES POINT

Jacques Point, or 'Jakes', is renowned for its superb left-hand reef break along the point, and is popular with experienced surfers. Spectators can join in on the action by watching from the beach, whilst less experienced surfers can surf in Jakes Bay.

PINK BEACH

At Jacques Point You'll also notice something a bit peculiar about the colour of the sand. Due to naturally occurring garnet crystals, the beach takes on a pink hue most of the year. These weathered mineral deposits wash up creating the unusually pink-hued beach. As a naturally occurring phenomenon, the beach will vary in its coloured hues and intensity.

WORLD-CLASS FISHING

Kalbarri boasts some of Western Australia's best shore and boat angling. Try estuary fishing for whiting and black beam, or drop a net for blue swimmer and mud crabs. Fishing charters are great for both serious anglers and novices, regularly returning with a bounty of fish including mackerel, tuna, snapper, dhufish, coral trout and bald chin groper. Western Rock Lobster (crayfishing) tours are also popular, with patrons often able to take home part of the catch.

Season Dates for catching demersal scale fish from a boat along the coastline from Cervantes to Kalbarri will be prohibited from 1 February to 31 March (inclusive); 1 August to 15 September (inclusive); 15 October to 15 December (inclusive). Visit fish.wa.gov.au for more information.

WHALE WATCHING

Join a whale watching tour between June and November and set off to see the humpback whales in their natural environment. Keep your eyes peeled for mothers and their calves as they migrate south towards their Antarctic feeding grounds. It's common to see whales breaching, spy hopping (popping their heads up out of the water), and pec and tail slapping.

QUAD BIKING

For a different way to explore the coastline, ride your own quad bike or buggy along Wagoe Beach on a guided tour. Enjoy the wind in your hair whilst taking in breathtaking views and spotting migrating humpback whales (in season).

SOAR OVER KALBARRI

A scenic flight over Kalbarri and its surrounds offers a unique and dramatic perspective of the ancient landscapes. Take in a true scale impression of the area's immense scope and scale, and witness the wonders of the National Park, Coastal Cliffs, nearby Pink Lake and the Houtman Abrolhos Islands from the best possible vantage point – the air!

MICROBREWERY AND SEAFOOD

A trip to Kalbarri isn't complete without a fresh, local seafood meal. Head to Finlay's Microbrewery & Seafood Restaurant, a uniquely Australian outdoor dining experience with an onsite microbrewery and live music every Sunday.



NATURE PLAY

The Nature Playground on the Kalbarri Foreshore is an ideal activity for families, featuring an impressive flying fox, wooden lookout tower and shady trees to protect children from the sun. Parents can relax at picnic tables, with cafes and restaurants nearby.

PELICAN FEEDING

Meet Kalbarri's resident pelicans at 8:45am each morning, as they make their way to the grassed area on the Kalbarri Foreshore across from the Pelican Café (a great spot for breakfast). Here, local volunteers feed and share information about the pelicans whilst spectators watch on. This tradition began with a local Kalbarri fisherman, who cleaned his catch and threw scraps to the pelicans.


WILDERNESS WILDFLOWERS

From July to October, over 1,000 species of wildflowers progressively burst into bloom around Kalbarri and throughout the Kalbarri National Park, particularly along the tops of the coastal cliffs and gorges. Many species are endemic to the region, including the Kalbarri spider orchid, cats paw and Murchison Rose. Contact the Kalbarri Visitor Centre for information on where to find seasonal wildflowers, or join a local guided tour with D'Guy Charters.



Kalbarri has been referred to as Western Australia's favourite oudoor holiday playground.





KALBARRI NATIONAL PARK

Kalbarri National Park is one of Western Australia's most spectacular parks, home to ancient gorges and otherworldly landscapes. Over 186,000 hectares in size, the park is located at the lower reaches of the Murchison River and encompasses inland gorges and coastal cliffs. Delight in a myriad of unique wildflowers in season, and find ancient traces of the first life on land.

INLAND GORGE SITES

Over the past 400 million years the Murchison River has carved its way into the landscape, creating magnificent red and white banded gorges which stretch 80km towards the ocean. Explore the depths and heights of the river gorges and admire the flora beauty of the vast, rolling sandplains.

THE ICONIC NATURE'S WINDOW

Located just 600m from The Loop carpark, Nature's Window is one of Western Australia's most iconic natural attractions. Walk down a picturesque trail to view the rock formation that perfectly frames the upstream view of the Murchison River. Nature's Window is the beginning and end of The Loop Trail, an 8km walking trail (class four hike). Please note all trails can be difficult in the summer months, due to heat.

KALBARRISKYWALK (KAJU YATKA)

Twin skywalks project 25m and 17m beyond the Murchison Gorge rim and sit 100m above the river in the Kalbarri Skywalk Precinct. Take in mesmerising views of rustred gorge cliffs, river and bushland from high above, and spot Nature's Window on the other side of the gorge. Situated at the Inyaja Wookai Watju site (the West Loop), the universally accessible precinct features the skywalk, carpark, interpretive signage sharing the history and culture of the Nanda people, shade shelters, toilets and an eco-friendly café (open daily with seasonal changes).

Z-BEND LOOKOUT & TRAILS

Only 600m walk from the carpark is the Z-Bend Lookout, offering what many consider to be the most breathtaking view of Kalbarri National Park. Below the lookout, the Z-Bend gorge plunges 150m down to where red river gums create a striking contrast of earthy hues of the Tumblagooda sandstone. The more adventurous and hikers will enjoy the 6km Four Ways Trail (Idinggada Yina) or Z-Bend River Trail, with steep descents and ladder climbs leading to river access with spectacular scenery. You'll even be able to view the ancient sea scorpion (Eurypterid) tracks and impressions left in the sandstone.

DRINK UP!

ROSS GRAHAM & HAWK'S HEAD LOOKOUT

A short walk from the carpark, Ross Graham is the easiest place in the national park to access the Murchison River's edge. It's an ideal location to enjoy a walk or picnic along the river banks, whilst the Hawk's Head picnic area and wheelchair accessible lookout boast stunning views and the chance to spot rare black footed (flanked) rock wallabies among the rocks.

360° VIEWS AT MEANARRA HILL

Sitting 207m above sea level, Meanarra Hill is the perfect vantage point for 360' views of Kalbarri and the Murchison River flowing into the Indian Ocean. The Hill has a Welcome to Country and interpretive signage about the landscape and traditional owners: the Nanda people. It's ideal for photos, especially at sunset!

COASTAL CLIFF SITES

Kalbarri's coastline features magnificent, towering cliffs which plummet 100m down to the ocean waves below. Starting at Red Bluff, just south of town, the dramatic cliffs extend 13km south to the national park's southern boundary. These national park sites are free of charge. Numerous sign-posted pathways and lookouts provide safe exploration of the rugged coastline, with great vantage points to spot migrating humpback whales between June and November.

NATURAL BRIDGE & ISLAND ROCK

Natural Bridge and Island Rock are the southernmost sites of the Coastal Cliffs, both easily accessible from their carparks. Visitors can enjoy stunning ocean views and look out over the Natural Bridge for marine life including whales and dolphins. The resilient Island Rock was once part of the shoreline and now stands against the forces of the ocean as a solitary 'sea stack', reminiscent of the Twelve Apostles. A boardwalk connects the Natural Bridge and Island Rock lookouts, providing stunning views, accessible from either carpark.

BIGURDA TRAIL & THE GRANDSTAND

Getting its name from the indigenous word for a small kangaroo, the 8km (one-way) Bigurda Trail connects Natural Bridge to Eagle Gorge and provides stunning coastal views with great photo opportunities along the way. Make sure to stop at the Grandstand, located halfway along the trail, to peer into Kalbarri's deep cavernous cliffs from the walkway above. Marvel at seasonal wildflowers from July to November, and spot dolphin pods and humpback whales frolicking in the ocean.

EAGLE GORGE

Take in views from the Eagle Gorge lookout, named after the wedge-tail eagles that nest in the area. These magnificent birds can often be seen soaring through the sky searching for prey. A stepped rocky path leads to a secluded beach so please use caution if you choose to explore this area.

POTALLEY

Pot Alley was named by local cray fishermen after losing many pots to this hazardous cove. Enjoy spectacular ocean scenery amidst the expansive rugged gorges, or walk the short track to the remove beach below (note: swimming is not recommended).

RAINBOW VALLEY & MUSHROOM ROCK NATURE TRAIL

Informative signage takes you back 400 million years as you wander along the marked circuit that connects Rainbow Valley and Mushroom Rock. Allow between one and two hours for the walk, where you can marvel at the varied geological formations and see kangaroos feeding (best seen at dawn and dusk) amongst the coastal heath.

RED BLUFF TO BEACH TRAIL (GABA GABA YINA)

Red Bluff beach is a popular location for swimming and fishing. Featuring a picturesque white sandy beach, contrasted against striking rust red rocks, the Bluff is particularly spectacular at sunset or for whale watching from the Pederick Lookout. Follow the Gaba Gaba Yina, a 1.4km hike down from the lookout to Red Bluff beach, for amazing views across the ocean and of impressive rock formations. The track is steep with loose surfaces, so be alert.

National Park entry fees apply when visiting the inland gorge sites. All sites within the National Park are sealed and accessible by 2WD, however please note it's requested not to tow caravans, boats or trailers into the National Park as minimal parking is available. Unhitch towed items in town before entering the National Park as no towed items are permitted at Z-Bend Loop or Nature's Window. Pets are also not permitted within the National Park.

POT ALLEY



HORROCKS

Authentic, accessible and affordable, Horrocks is an ideal family beach destination. Sheltered waters and world class beaches offer great conditions for swimming, fishing, surfing, diving, stand up paddleboarding, kayaking, kitesurfing and windsurfing.

BOWES RIVER

The Bowes River Mouth is a scenic beach popular among surfers and fishing enthusiasts. During the warmer months a pontoon is moored for swimmers to enjoy, and the jetty is popular for fishing and squidding. 4WDers can let their tyres down at the River Mouth and enjoy driving along the white sandy beach (note: the sand is quite soft, best for experienced 4WDers).

The River Mouth is also home to an abundance of wildlife, including pelicans, black swans, ducks, heron, egrets, eagles, terns and osprey. Migrating humpback whales are commonly spotted in season from the Whale Watching Lookout, located on the lefthand side of Horrocks Road at the top of the hill, just before you enter the township.

LITTLE BAY

4.5km north of Horrocks is Little Bay, a small, quiet campsite accessible only by 4WD. Sheltered waters, white sand dunes and an abundance of natural beauty make Little Bay a popular day trip and camping destination. Facilities include beach huts, a jetty, boat ramp, playground, grassy area and barbecue.

INDIGENOUS CULTURE

The sandstone escarpment following the river is rich in Indigenous culture. Visit the ancient Willigully Caves, near the junction of Bowes River Road and Horrocks Road, which feature a stunning granite overhang and stencilled artworks (such as hands) on the rocks. The artworks were created by the local Nanda people to communicate their traditions and beliefs.

PORT GREGORY

Originally developed to serve the area's Geraldine Mine, Port Gregory is now a scenic fishing village encircled by 5km of exposed coral reef. The town is popular for fishing, snorkelling, diving and coastal 4WDing. Guided buggy tours operate between April and November and provide fascinating insight into the town's history, the coastline and the iconic Pink Lake (Hutt Lagoon).

PINK LAKE (HUTT LAGOON)

The mesmerising Hutt Lagoon, also known as Pink Lake, is an iconic sight along the picturesque coastal road between Port Gregory and Kalbarri. The dreamlike lake draws visitors from near and far, and astounds onlookers with its vivid waters. The lake gets its colour from the presence of dunaliella salina, a carotenoid producing algae, with the shade ranging from hot pink to red to lilac depending on the time of day, season and cloud cover.

Keep an eye on the hashtag #HuttLagoon on Instagram for current Pink Lake shots. There are dozens of photos posted every day, so you can get an idea of how the lake is looking.

The best time to visit is between 10am -2pm when the sun is at it's highest point, cloudless days will also benefit the colour of the lake. It's hard to predict what the lake will look like at certain times of year, as it's a natural phenomenon controlled by the elements. Summer provides more intense sunlight and less cloud coverage, but could also lead to less water in the lake. On the other hand, winter would see a fuller lake but more cloud coverage.

A dedicated, unsealed parking area located along Port Gregory Road is the best place to stop to see the lake from the ground. Or, take a scenic flight for otherworldly views of the lake from above. Flights depart from Geraldton with Shine Aviation or choose to fly with Nationwest Aviation -Kalbarri Scenic Flights, departing from both Geraldton and Kalbarri.

LYNTON CONVICT HIRING STATION

Tucked away at the foot of rolling hills, the Lynton Convict Hiring Station's stone buildings once housed convicts who worked on the Geraldine mine and local pastoral stations. The convict facilities were built in 1853, and some of the buildings have been carefully restored. Stop by to stretch your legs and learn about the history of the station through informative signage.

EXPLORE KALBARRI

STAY FOR 3-4 DAYS

🛱 MARCH-OCTOBER

DAY 1

PERTH TO KALBARRI (50 MINUTE FLIGHT & 162 KM DRIVE)

Flight: Before booking flights, arrange to hire a car with Avis Australia. Depart Perth for Geraldton Airport with Qantas or Nexus Airlines. Collect your hire car and drive north to the town of Kalbarri.

Take the Nabawa-Northampton road north of the airport, which takes you through the Chapman Valley area (spectacular driving during wildflower season). If you are travelling with kids, the Chapman Valley Fishing Park is a 25-minute drive north of Geraldton.

Pop through Northampton to check out the 9 footy legends along the main drive. Make sure to take the scenic coastal drive into Kalbarri to see the **Pink Lake**, Hutt Lagoon. It is its most vibrant in the middle of the day when the sun is highest.

Overnight: Kalbarri

DAY 2

KALBARRI

There are just too many things to see, do and experience - but with two full days in Kalbarri you will be able to cross off a few of our favourites:

- Explore Kalbarri National Park's ancient inland sites, including the Kalbarri Skywalk, Nature's Window, the Loop Trail, Z Bend Lookout and River Trails.
- · Go Quad biking at Wagoe Beach.
- Scenic flight to the nearby Abrolhos Islands and over the Pink Lake with Kalbarri Scenic Flights.
- Snorkelling Blue Holes beach.
- Sunset cruise along the Murchison River with Kalbarri Wilderness Cruises.
- Canoe the Kalbarri National Park gorges with Kalbarri Adventure Tours.

End the day at Kalbarri's microbrewery, Finlay's, which also serves fresh, locally caught seafood from Kalbarri and Shark Bay.

Overnight: Kalbarri



DAY 3

KALBARRI

Another day to tick off anything you couldn't cover yesterday and to continue exploring the beautiful landscapes of the area. Explore Kalbarri National Parks coastal gorges, Red Bluff Lookout, Pot Alley and venture across the Boardwalk that connects Natural Bridge to Island Rock.

Enjoy one the many bushwalks available along the coast and keep an eye out between July and October for Humpback Whales breaching the surface as they make their annual migration along the Coral Coast.

Take a cruise up the Murchison River or explore the upper river and inland gorges in a canoe/kayak. Finish the day with a Stargazing experience at the Kalbarri Skywalk.

Overnight: Kalbarri

DAY 4

KALBARRI TO PERTH (162 KM DRIVE & **50 MINUTE FLIGHT)**

Start your morning right with a coffee or breakfast from the Pelican Café and stroll across the road to witness the Pelican Feeding at 8:45am daily. Run by volunteers this is an informative and enjoyable experience for the whole family.


As you drive into Geraldton for your

afternoon flight leave the North West Coastal Highway, and turn onto Dean Street, following it to the foreshore to Horizon Ball, Geraldton's #instaworthy art sculpture.

Have more time? Pop into Latitude Jewellers or Chimere Pearls to admire the amazing Abrolhos Pearls and maybe collect yourself a holiday momento.

Flight: Depart Geraldton for Perth.





FINLAY'S BREWING CO

Indulge in our craft beers, brewed onsite to capture the spirit of Kalbarri. Whether you're a craft beer aficionado or a curious newcomer, our refreshing range has something for everyone.

> Sample four flavours with a beer paddle or grab a few cans to take home!

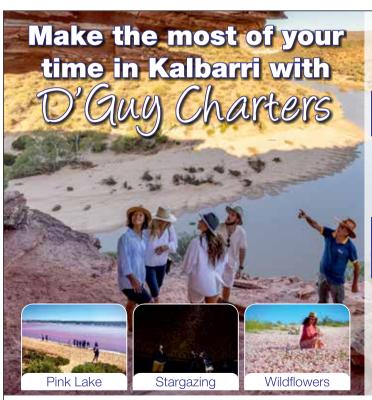
Pair your drinks with a meal at our seafood restaurant, where we serve fresh, local catches in a quirky, open-air setting.

> Join us for live music every Sunday arvo. Everyone's welcome - kids and fur babies too!



A uniquely Australian award-winning outdoor seafood restaurant and brewery

> 13 Magee Cr, Kalbarri finlayskalbarri.com.au



Our local guides make for a real holiday experience where self-driving is just a hassle.

Book our daily tours and choose from the following:

- Skywalk Tour
- Inland River and Gorges Tour
- Pink Lake and Coastal Cliff Tour
- Sunset and Stargazing Tour
- Kalbarri Stargazing Tour

Witness an abundance of Wildflower blooming during Spring (August to October) and join our seasonal tours:

- Kalbarri Wildflower Tour
- Best of Mid West Wildflower Getaway (multiday tours depart from Perth)

Feel free to contact us to customize a tour or private charter for any special occasions in Kalbarri.



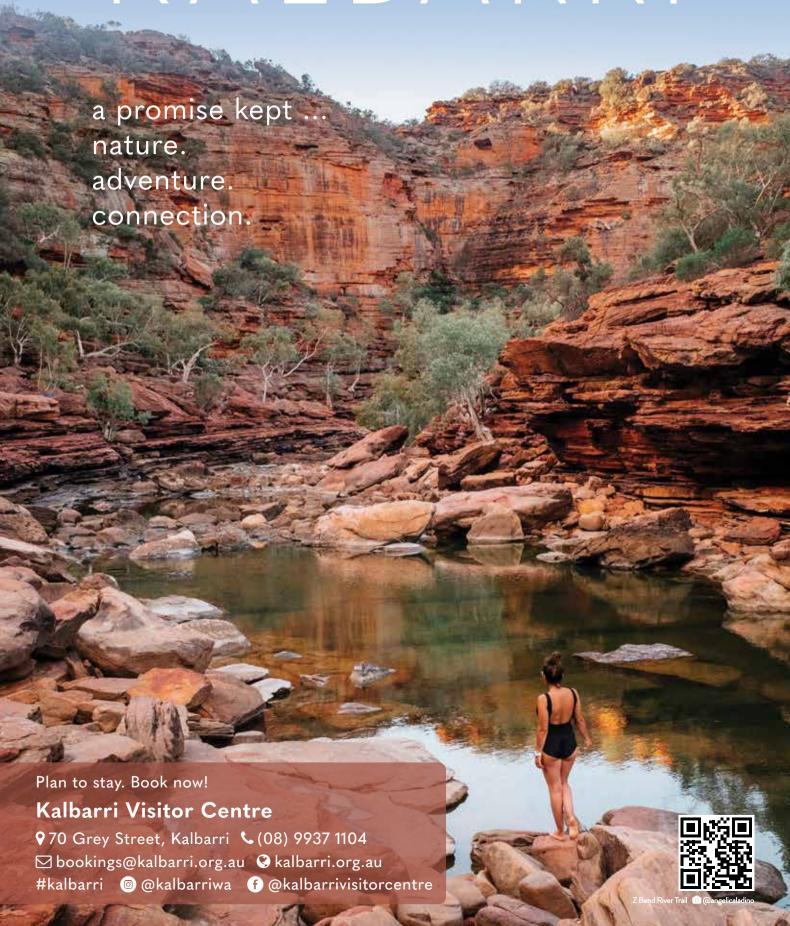



bookings@dguycharters.com.au www.dguycharters.com.au













Discover Wonder & Warmth Dut West



Scan to explore caravan & camping shows, download the ultimate guide to planning your adventure and so much more!

caravanwa.com.au | @caravanandcampingwa







22 Porter Street, Kalbarri **(**08) 9937 0000

☐ info@kalbarriedge.com.au

& kalbarriedge.com.au

Central Kalbarri Town location, offering selfcontained and well-appointed studio apartments along with spacious 1 & 2 bedroom spa apartments with deck and private BBQ. Free Wi-Fi and Foxtel.

Stroll into town or relax by the resort pool with guest BBQ area and a giant chess game.

> Experience sensational dining at our locally renowned Edge Restaurant.







KALBARRI TUDOR HOLIDAY PARK

Idyllic location, just 4-minutes walk to the beach, town's best restaurants/cafes, taverns, bakeries and shopping area. Shady, lush green lawns, heated swimming pool, campers kitchen, TV Room, BBQs, playgrounds, jumping pillow with friendly atmosphere.

Choose from modern villas, cabins, motel and units, RV, ensuite, powered and unpowered sites.





10 Porter Street, Kalbarri, Western Australia











Port Gregory is a small quiet fishing village that is the perfect place to base vourself to visit the local surrounds of Kalbarri, the gorges and the convict ruins at Lynton Station.

Situated within walking distance of the famous Hutt Lagoon (Pink Lake) our family friendly park is the perfect spot from which to enjoy fishing, swimming, snorkelling and everything the beautiful coral coast offers.

Our park offers grassed sites, clean ablutions, ensuite and standard cabins and powered sites. With a kiosk on site and pets welcome* there's no reason not to visit us soon! * Conditions apply





Bookings: (08) 9935 1052 admin@portgregorycaravanpark.com.au portgregorycaravanpark.com.au



Pink Lake Buggy Tours pinklaketours.com.au



MOBILE/CELL PHONE RECEPTION

It is recommended you purchase a Telstra SIM card as your phone carrier, given their regional coverage is more efficient in the Coral Coast.

DRIVE ON THE LEFT

In Australia, cars travel on the left of the road and speed is in kilometres (km) per hour. When overtaking, make sure you have a clear view of oncoming traffic and use your indicator to signal your intentions to other drivers.

ROAD CONDITIONS

Sealed roads are easily accessible, but be aware that heavy rainfall can lead to road closures due to flooding. Unsealed roads are less reliable, especially during periods of high rainfall. Updates on road conditions can be found through Main Roads Western Australia (mainroads.wa.gov.au) or the local visitor centre.

ROAD SAFETY

The Coral Coast region is home to long stretches of road. Make sure you stop regularly to take a break from driving. We recommend sharing the driving where possible. The speed limit for open roads is 110km per hour, and 50km per hour in towns and built up areas. However, pay close attention to road signs along the way. When driving, refrain from using mobile devices, ensure you are always wearing your seatbelt, and never drive under the influence of alcohol or drugs.

CALL AHEAD

Where possible it's best to book ahead as tours, restaurants, accommodation and attractions may be booked out. You can plan or take inspiration from the information on australiascoralcoast.com or call ahead to one of the visitor centres.

ROAD TRAINS

When travelling through the Coral Coast, you're bound to come across road trains or extra-large trucks spanning around 60m in length. Only overtake if you can see clearly ahead, and be cautious that dust and stones can flick up on unsealed roads.

FUEL UP & CHARGE UP

We highly recommend tracking your fuel and stopping when possible. Food and fuel can generally be found every 100 -300km, but LPG Gas and Electric charge stations are not available in all areas. Please keep in mind that not all fuel/petrol stations are open 24 hours. Check where to find electric car charging stations here: australiascoralcoast.com/plan/getting-herearound

WATCH OUT FOR WILDLIFE

Particularly at dawn and dusk - make sure you're extra vigilant when driving. It is not uncommon to encounter wildlife such as kangaroos and emus, or stock such as cattle and sheep wandering the road. Numerous cattle stations are unfenced, but if you do come across a gated road, be sure to leave the gate as you found it, (i.e. open or closed).

STAY SUN SMART

Be mindful of your exposure to the sun, particularly between 10am and 3pm when UV radiation is the most intense. Be sure to cover your skin where possible, and apply sunscreen regularly, especially if swimming. Also remember to drink plenty of water to avoid dehydration.

PICK UP A PARK PASS

Visitor fees apply at national parks in the Coral Coast region and a range of passes are available to suit your holiday. Park Passes can be bought online and are also available at a range of outlets including selected visitor centres. Selected national park camp sites can be prebooked at parks.dpaw.wa.gov.au/park-stay. This guarantees a great campsite in a range of incredible locations. For more information visit *parks.dpaw.wa.gov.au* or contact Parks and Wildlife on +61 8 9219 9000.

HOLIDAY PARK PASS

Holiday passes are available for five days, fourteen days or four weeks, depending on the length of your trip, and are a great option for short trips.

Fee: \$30 for a five day pass, \$50 for a fourteen day pass and \$70 for a four week pass. Passes are valid for one vehicle with up to twelve occupants.

ANNUAL PARK PASS

For those planning extended or multiple trips, annual passes offer great value.

Fees: \$30 for an annual local park pass, or \$130 for an annual all parks pass providing unlimited entry to any WA park for twelve months. Passes are valid for one vehicle with up to twelve occupants.

Note: Park passes do not include camping and separate fees apply.


FLYING A DRONE

Check the Parks and Wildlife website (exploreparks.dbca.wa.gov.au/dronesparks) before flying drones, as there are regulations in place to protect areas of Aboriginal significance, and areas with protected wildlife and flora.

SHARK BAY

Known as Gathaagudu, meaning 'two waters' to the local Malgana people, Shark Bay is a World Heritage Listed Area. The Bay is rich with indigenous culture and home to the iconic Shell Beach, quaint town of Denham, peaceful Monkey Mia, otherworldly Francois Peron National Park, idyllic Dirk Hartog Island and the westernmost point of mainland Australia – Steep Point.





SHARK BAY HIGHLIGHTS



Meet the friendly local dolphins at Monkey Mia



Drive through Francois Peron National Park by 4WD



Learn about the local Aboriginal culture and history



Visit the world-famous shell beach



Experience Dirk Hartog Island, offering stunning natural beauty and untamed wilderness



Meet the Dugongs of Shark Bay on a wildlife cruise



Wonder at the local marine life at Ocean Park Aquarium



Spend a day at Little Lagoon



Visit the Shark Bay Discovery Centre to learn more about the region



Enjoy a therapeutic soak in the Peron Homestead hot tub in François Peron National Park

TOP 3 TRAILS



Wanamalu Trail (4WD access only) - 3.6 km Nicholson Point Walk Trail - 5 km Eagle Bluff Boardwalk - 300 m





Best time to visit Denham & Monkey Mia: March-October

Best time to visit Dirk Hartog Island: March-October (weather) August-September (wildlife)



8.5 hrs or 838 km



Regional Express flies Perth to Monkey Mia (Shark Bay) airport



ASK A LOCAL

Shark Bay World Heritage

sharkbayvisit.com.au

SHARK BAY WORLD **HERITAGE AREA**

A wonderland of world-class natural attractions, the Shark Bay World Heritage Area covers over 22,000sq km, 66% of which is marine based. The colourful and diverse landscapes, endemic flora and fauna and world-class examples of the Earth's ecological processes rank the area as one of our planet's most important wilderness regions.

DUGONGS

The 12 species of seagrass found in Shark Bay cover over 4,000 square kilometres (approximately the size of the Perth metropolitan area), and support a high diversity of fauna such as dugongs, dolphins, fish, turtles and crustaceans. This sea grass is a vital food source for one of the most stable dugong populations in the world - over 10,000 dugongs, or 10% of the world's total dugong population, inhabit the Shark Bay region. Dugongs can be found year round but are most active between September - May and can be encountered on a wildlife cruise.

TURTLES

Loggerhead and green turtles can often be spotted from wildlife cruises through the Shark Bay Marine Park. An estimated 70% of loggerhead turtles found in Western Australia nest in Shark Bay, at Dirk Hartog Island's Turtle Bay, Steep Point's Shelter Bay and Dorre Island. Dirk Hartog Island is home to Australia's largest, and one of the world's five most important, loggerhead turtle breeding colonies.

HAMELIN POOL STROMATOLITES

Head to Hamelin Pool to see the world's oldest living lifeforms - the 3.5-billionvearold stromatolites. Hamelin Pool is one of just two locations on earth where living marine stromatolites exist, and the location contains by far the world's largest colony. To get up close to the Stromatolites, book a 4WD & snorkelling tour taking you to exclusive access pristine beaches and stunning clear waters. Note: the Hamelin Pool Stromatolites Boardwalk is currently closed. The Stromatolites can be seen from the Hamelin Pool quarry or from above on a scenic flight.



STUNNING SHELL BEACH

Stretching over 70km with a depth of 10m, the pristine Shell Beach is made up of billions of tiny cockle shells and was named a top beach by National Geographic. On a still day, the ocean at Shell Beach transforms into a palette of intense greens and blues - and the water is incredibly salty, making it easy to float.

SUNSET AT EAGLE BLUFF

Located south of Denham, Eagle Bluff features spectacularly high cliffs and stunning views across the Denham Sound. A 200m walkway provides a great vantage point to lookout for turtles, rays and large fish cruising around in the shallows. Time your visit with sunset for an extraordinary experience.

AUSTRALIA'S WESTERNMOST POINT

Accessible only by experienced fourwheel drivers, Steep Point is known by Western Australians as a top landbased game fishing location. The area is also a great diving location full of rays, fish and colourful corals, and features the magnificent Zuytdorp Cliffs, which tower 200m above sea level. Steep Point offers camping at various locations and breathtaking views, including False Entrance and Thunder Bay Blowholes, and is the departure point for the barge to Dirk Hartog Island. Visit for the day on tour by boat, 4WD or scenic flight.

CRUISE THE BAY FOR WILDLIFE

Explore the Shark Bay Marine Park on an eco-tour from Denham or Monkey Mia. Home to more than 320 species of fish, cruises of the Marine Park always impress with turtles, dolphins, manta rays, humpback whales (in season) and dugongs spotted on tour.

EXPLORE WITHOUT GETTING WET

Shark Bay's Ocean Park Aquarium protects rescued turtles, sharks and fish, and allows visitors to meet them up close on guided tours run by marine specialists. Tours run continuously throughout the day. The onsite Ocean's Restaurant offers great food and spectacular ocean views.



DIVING & SNORKELLING

Divers are spoilt for choice in Shark Bay. The jewel in the crown has to be a day at Steep Point, exploring Monkey Rock, whilst the crystal-clear waters of Dirk Hartog Island offer excellent snorkelling conditions. Thrill seekers can try an up-close, no-cage dive in Ocean Park Aquarium's tank with lemon and sandbar sharks. Snorkel with the locals in crystal clear waters at Bottle Bay and Shelter Bay.

SCENIC FLIGHTS

Explore the Shark Bay World Heritage Area on a scenic flight over the coast and landscape. There are ample opportunities to see manta rays, turtles, humpback whales (seasonally) and the elusive dugongs whilst flying over the area's iconic destinations. Watch the cliffs of Francois Peron National Park glow red and orange with a sunrise or late afternoon sunset flight. Flights depart from Monkey Mia Airport with a variety of tours on offer.

LITTLE LAGOON

Denham's Little Lagoon is a a spectacular stretch of calm water ideal for swimming, kayaking, and kite surfing. Laze about on the sandy beach, stroll around the lagoon and enjoy excellent BBQ facilities along the south shore. Home to multitudes of marine creatures and birds, the winding Little Lagoon creek is a good spot to practice the 'Shark Bay Shuffle' to avoid stone fish in the area.

DENHAM

Denham is the gateway to the Shark Bay World Heritage Area. Positioned on the beachfront, the town offers a mix of accommodation, cafes and restaurants, and is a departure point for cruises and tours.

SHARK BAY WORLD HERITAGE DISCOVERY & VISITOR CENTRE

The Shark Bay World Heritage Discovery & Visitor Centre celebrates Shark Bay's ecosystem biodiversity and explores the area's World Heritage listing, history, natural landscapes and animals. Visit the HMAS Sydney II memorial and the Fire on the Water exhibition, with a 15-minute 3D film and accompanying exhibit telling the story of the battle between the HMAS Sydney II and HSK Kormoran, tracing the events of this World War II naval battle 200km off the coast of Shark Bay. The Rose de Freycinet Art Gallery houses visual art and photography of the region and touring exhibitions of celebrated artists. The centre is open daily except Christmas Day, New Year's Day and Good Friday.

FUN ON THE FORESHORE

Kids will love the shipwreck themed playground on Denham's Foreshore, with a nearby pontoon to jump off and swim around the bay. Add a flip-flop, jandal or holiday footwear to the "Thong Shack" – ask a local where it's located on Denham Beach!

WALKING TRAILS

The 5km Nicholson Point trail meanders from Denham along the beach to Little Lagoon, showcasing a large range of plant species and bird life. Denham's Discovery Trail will take you past sites of historical significance in town, covering 2.3km.

KITE SURFING

Shallow waters and summer winds make Shark Bay an ideal kite surfing destination for beginners and experts alike. Book a lesson or join a kite surfing safari from Denham.

YEAR-ROUND FISHING

The lure of catching the coveted pink snapper and many other species of fish attracts many recreational fishers to Shark Bay, and the area's protected waters sustain extensive seagrass beds which are key nursery areas for fish, prawns and scallops. Fishing tours from Denham are a great way to access the best local spots. Stop by the Visitor Centre for current fishing information.

Feeling peckish?
The Old Pearler Restaurant
offers a unique
dining experience.





FRANCOIS PERON **NATIONAL PARK**

Otherworldly is an accurate description of Francois Peron National Park, where the desert meets the sea. The National Park is renowned for its contrasting red desert cliffs, white beaches and turquoise blue waters, along with its free roaming wildlife such as mammals, lizards and birdlife. Francois Peron offers a wilderness experience through arid shrublands, rolling sandplains and coastal scenery.

FOUR-WHEEL DRIVE ECO-TOUR

No 4WD? No problem! Explore François Peron National Park on a 4WD eco-tour. Shark Bay is a wildlife haven, home to 17 species of mammals, 98 species of reptiles and amphibians, and more than 230 species of birds. Spot bungarra and thorny devil lizards, emus and cormorant (birds) in this spectacular World Heritage area, and keep an eye out for the National Park's famous hydroplaning dolphins - an unusual technique for catching fish.

ABORIGINAL CULTURAL TOURS

Guthaagudu (meaning 'two waters') is the Aboriginal name for Shark Bay, which is home to the Malgana people. Gain an Indigenous perspective into Shark Bay by joining a guided tour with a local Malgana guide. Learn about the area's history and its many plants and animals, try your hand at animal tracking, discover which plants make good bush tucker and medicine. and visit sites that have held cultural significance to local Indigenous people for thousands of years.

HOT TUB AT THE HOMESTEAD

Only 7km into the François Peron National Park, the Peron Homestead is a historic site with a small interpretive centre, walk trail and 'hot tub', where visitors can soak in warm artesian waters that once supplied water to stock on the former Peron Station. The Homestead is accessible by 2WD vehicles and offers a glimpse into life in the 1950s, when the Park was a working sheep station. The interpretive centre depicts stories of Indigenous inhabitants, European colonisation and the highly successful conservation program, Project Eden.

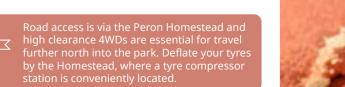
The nearby lawn and barbecue are great for picnics. Guided tours operate from Denham, or take a self-guided walk using the Homestead's informative signage.

CAMP ON RED DIRT BY BLUE WATERS

A range of designated basic campsites are located in François Peron National Park, most notably at Herald Bight, Big Lagoon, Bottle Bay and Gregories. Gas barbecues are supplied. Many campsites lead to top fishing spots along the coastline and are great places to spot marine life or bird colonies. You'll find prints left by emus, reptiles and mammals such as endangered bilbies. Note: campfires and pets are not permitted in François Peron National Park, and visitors should bring their own water and remove their own waste.

DRINK UP!

Drinking water is not available so be sure to bring an adequate supply of 3 to 4 litres per person per day, or join an organised tour.





CAPE PERON & SKIPJACK POINT

Cape Peron and Skipjack Point are found at the northern end of Francois Peron National Park and are joined by a 1.5km cliff-edge trail, the Wanamalu Trail. The trail provides excellent views of the coastline whilst informative signs along the way provide an introduction to the features of the area. Two viewing platforms at Skipjack Point offer striking coastal views and the opportunity to view Shark Bay's abundant marine life.

BEAUTIFUL BOTTLE BAY

Located on the western side of Francois Peron National Park, slightly south of Cape Peron, Bottle Bay is home to plunging red sea cliffs which frame a coastal landscape of red, white and blue. Bush camping, 4WDing and beach fishing are popular here in addition to swimming and boating.

SALT-LAGOON BIRRIDAS

An unusual feature of Shark Bay is its gypsum clay pans, known as Birridas. These land-locked saline lakes support specially-adapted plant and animal species. The sea has also re-flooded some coastal Birridas, creating the inland bays of Big Lagoon and Little Lagoon, which are known for their beauty and thriving ecological significance. Big Lagoon is home to dugongs, dolphins and green turtles, and offers camping (4WD access only), whilst Little Lagoon is a natural nursery for crabs and whiting, and offers day-access only with BBQ facilities. Kayak the lagoons or see them from above on a scenic flight.

MONKEY MIA

Monkey Mia Conservation Park is home to the world-famous Monkey Mia dolphins, and is a must-visit destination for families, kayakers and nature lovers.

THE BOTTLENOSE DOLPHINS

The Indo-pacific bottlenose dolphins of Monkey Mia are famous for their daily ritual (stretching back over 40 years) of swimming to shore, giving you the opportunity to see wild dolphins up close. Stand at the water's edge of the 'dolphin experience area' and enjoy the thrill of dolphins approaching you in the shallows under the supervision of a Park Ranger. Being wild animals, the number of dolphins and time of day they visit varies, however they often visit the shore between 7:45am and 12pm. Arriving at 7:30am is recommended for the best experience.

NATURE CRUISE

Take a cruise into the bay in search of dugongs, dolphins and other endangered marine life who call this World Heritage Area home.



Visitor fees apply when visiting Monkey Mia, including resort guests. National Park passes are not valid for Monkey Mia Conservation Park.



DIRK HARTOG ISLAND NATIONAL PARK

For those who love a little seclusion, Dirk Hartog Island National Park offers a peaceful retreat featuring beautiful scenery and white sandy beaches. The island was the site of the first recorded landing on Australian soil by Europeans in 1616. Now a National Park, the island's environment is being restored with the removal of all feral animals and the reintroduction of many rare and endangered animals in the Parks and Wildlife Service's Return to 1616 project.

Air or boat transfers and accommodation must be arranged in advance. 4WDs are required and vehicle access is from Steep Point via barge. Prior bookings are essential. Fishing and 4WD day tours depart from Denham.

STAY ON THE ISLAND

Visitors with high clearance 4WD vehicles can choose to camp at National Park campsites on the island (park entry and camping fees apply). Alternatively, guests can stay in a range of accommodation offered by the Dirk Hartog Island Lodge, located within the original limestone shearers' quarters built over a century ago.

PINK LAKES AND SECLUDED BEACHES

Water in every direction! Visit the impressive False Bay Blowholes and Surf Point Sanctuary Zone, where you can spot countless nervous sharks in the shallows. Guided and self-guided walks depart from the Lodge's Homestead and go past Rose de Freycinet Lake, aptly named due to its rose colour (best seen August - May). Day tours from Denham also offer the opportunity to go fishing, snorkelling and 4WDing.

WILDLIFE SPOTTING

Head to Turtle Bay to spot the endangered loggerhead turtles, but be mindful not to disturb them - especially if you are visiting during the mating, nesting or hatching seasons (December - April). A variety of lizards, birds and frogs also inhabit the



island, and rare mammals like the banded and rufous hare-wallabies are bouncing back from the brink of extinction in the absence of feral cats. Wildlife can be spotted from the secluded National Park campsites or on 4WD day tours or guided walks.

HISTORY AND HERITAGE

Dirk Hartog Island was the site of the first recorded European landing on Australian soil, placing Australia on world maps for the first time. Captain Dirk Hartog arrived on the 'Eendracht' on October 25, 1616 leaving a pewter plate nailed to a wooden post at the site now known as Cape Inscription. Visit the site of Dirk Hartog's landing and

the Cape Inscription Lighthouse, built between 1908 and 1910, on a guided day-tour to the exclusive northern end of the island, leaving from Denham (March -September). Learn more at the Shark Bay Discovery Centre in Denham.

ACTIVITIES FOR EVERYONE

You can spend your time doing as much or as little as you like at Dirk Hartog Island. Popular activities include fishing near the Blowholes, 4WDing and exploring the Wild Walks and Rockpools, swimming at secluded beaches like Surf Point, watching the last sunset in Australia on top of 600ft high cliffs and enjoying a BBQ beneath the stars.





SHARK BAY FLY AWAY

() STAY FOR 2 DAYS MINIMUM

Ë MARCH-OCTOBER

DAY 1

PERTH TO SHARK BAY

Flight: Depart Perth for Shark Bay with Regional Express (REX).

Fly from Perth to Monkey Mia airport, landing mid-afternoon. Before flying, make arrangements to hire a car or arrange an airport transfer (stay in Denham). Upon arrival, we suggest you ease into Shark Bay Time by enjoying an afternoon swim or beverage near the beach.

Tag on a buggy tour around the Pink Lake, to discover more about the local history, spot wildlife or admire wildflowers (in season).

Sunsets in Shark Bay are spectacular - join a sunset tour or cruise with Perfect Nature Cruises to enjoy the view from some of the area's best vantage points. After dinner look up and enjoy the stars from the beach. With very little light pollution, Shark Bay is a great place to absorb the immense vastness of constellations on show.

Overnight: Shark Bay

DAY 2

EXPLORE SHARK BAY

With a day in Shark Bay, there are just too many choices of things to see, do and experience, but here are a few of our favourite full or half day tours:

- François Peron National Park 4WD, aboriginal bushtucker or kayaking tour
- Scenic Flight see the area from above
- Dive the Bay at Steep Point or in the Aquarium
- Dirk Hartog Island visit for the day on a guided boat cruise for 4WDing and snorkelling. If you have the time - also stay for a night.

Enjoy your dinner, and then take part in an Indigenous Night Tour with Wula Gura Nyinda - a great way to immerse yourself in the cultural history of the Gathaagudu.

Overnight: Shark Bay

DAY 3

EXPLORE MONKEY MIA

Wake up early to meet the Dolphins of Monkey Mia. As they are wild animals, timing differs daily but the first feeding of the day is from approximately 7.45am.

The return flight to Perth is usually in the afternoon - make the most of your day by booking a morning wildlife cruise, sailing around Shark Bay spotting dugongs, turtles and rays. Or spend the day exploring local trails and visiting both the Little and Big Lagoon.

Flight: Depart Shark Bay for Perth






RAC Monkey Mia Dolphin Resort

Award winning beachfront resort and caravan park in one of WA's most iconic locations - all with the famous Monkey Mia dolphins right on your doorstep. Stay in self-contained beachfront villas with garden and pool view rooms or dorms. If caravaning or camping, choose from ensuite, powered or unpowered pet friendly sites - some on the absolute beachfront. Facilities include 2 pools, 2 restaurants, tour desk, mini golf, playground, camp kitchens & recreation room, BBO's and equipment hire.

1 Monkey Mia Road, Denham 6537 • Ph: (08) 9948 1320 reservations@racmonkeymiadolphinresort.com.au www.racparksandresorts.com.au/monkey-mia





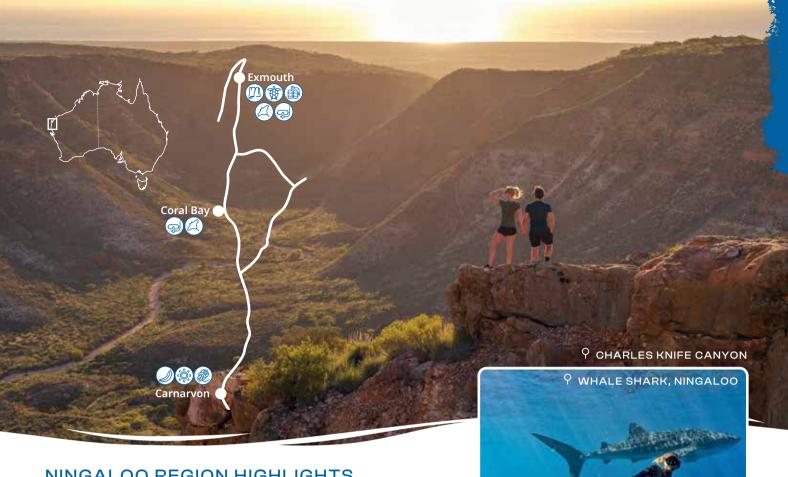


NINGALOO REGION

The towns of Carnarvon, Coral Bay and Exmouth each have their own unique appeal and are perfect bases from which to explore the underwater wonders and ancient landscapes that surround them.

Regarded as one of the last great ocean paradises, the Ningaloo Coast World Heritage Area is home to Australia's largest fringing reef system, stretching 300km from Red Bluff (near Carnarvon) to the Murion Islands in the north (off the coast of Exmouth).





NINGALOO REGION HIGHLIGHTS



Swim with Ningaloo's 'Big 3', whale sharks, humpback whales and manta rays



Visit the Space & Technology Museum in Carnarvon to discover the town's space history



Join a glass-bottom boat tour to see the incredible coral gardens of Ningaloo Reef



Experience outback life at a Coral Coast Station Stay



Hike Cape Range National Park's rugged canyons and gorges



Explore Exmouth's Ningaloo Aquarium and Discovery Centre



Learn the region's five Aboriginal language groups of the Gascoyne Region at Gwoonwardu Mia



Dive world class sites at Muiron Islands, Lighthouse Bay, and Exmouth's Navy Pier



Taste Carnarvon's produce along the 'Fruit Loop Drive Trail'



Fish from Carnarvon to Exmouth on a range of fishing experiences and tours

TOP 3 TRAILS



One Mile Jetty Heritage Walk - 2.5 km Mandu Mandu Gorge Trail - 3 km Yardie Creek Gorge Trail - 2 km



Best time to visit Ningaloo: March-October



Perth to Carnarvon: 9 hrs or 905 km Perth to Coral Bay: 11.5 hrs or 1132 km Perth to Exmouth: 13 hrs or 1260 km



Qantas flies to Exmouth's Learmonth Airport from Perth (year round). Regional Express flies Perth to Carnarvon (via Monkey Mia).



ASK A LOCAL

Carnarvon & Coral Bay **Visitor Information**

21 Robinson St, Carnarvon WA 6701

**** +61 8 9941 1146

☑ info@carnarvon.org.au

carnarvon.org.au

Ningaloo Visitor Centre

2 Truscott Cres, Exmouth WA 6707

+61 8 9949 3070

☑ reservations@exmouthwa.com.au

visitningaloo.com.au



CARNARVON

Ideally situated between the Shark Bay and Ningaloo Coast World Heritage Areas, Carnarvon is a hub of adventure and simultaneously a great place to rest, relax and recharge. Enjoy an abundance of fresh fruit, vegetables and seafood in the subtropical oasis whilst learning about the Gascoyne region's Indigenous and colonial pioneering heritage.

THE CACTUS GARDEN

South River Road is home to the #InstaFamous "Cactus Garden". Why is it there? It's one man's hobby garden! The first cacti were planted some 15 years ago and now there are over 30 cactus plants some of which are over 5m tall. Someone took a picture and put it on Instagram, and now the Cactus Garden is a must-see for visitors to town.

WEEKEND MARKETS

The Gascoyne Growers Markets operate every Saturday morning from late May to early October in front of the Visitor Centre. Market stalls offer local tropical fruits, homemade ice-creams, ready to eat meals and a wide variety of vegetables, herbs, honey, cakes, jams, relishes, plants and handmade crafts. The markets are plastic bag free, so don't forget your reusable bags!

FASCINE WATERWAY & THE HMAS SYDNEY II MEMORIAL

Carnarvon's scenic central waterway, known as the Fascine, features several grassed picnic areas with barbecues. a swimming pontoon and children's playground, and is an ideal spot to catch the sunset whilst enjoying some local produce. Along the Fascine is an HMAS Sydney II Memorial, featuring 645 plaques to commemorate the lives lost aboard with WWII naval ship. The memorial was opened in early 2016 to commemorate the 75th anniversary of the ship's sinking on 19 November 1941.

HERITAGE, ART & **CULTURAL WALK TRAIL**

Collect a guide from the Visitor Centre and set off along the Heritage, Art & Cultural Trail to learn about Carnarvon's heritage buildings and rich history. There are several striking historic buildings to discover along with public art, including a 26m long mural along Robinson Street which tells the town's history in a vivid way.

CARNARVON TRAMWAY WALK TRAIL

This 2.5km walk trail connects the town with the Heritage Precinct, with interpretive signage sharing information on local flora and fauna. The Tramway Bridge across the southern arm of the Gascoyne River was constructed in the 1900s to transport good between the port of Carnarvon and the town centre.

CARNARVON HERITAGE PRECINCT

O CACTUS GARDEN

Immerse yourself in fascinating local history in the Carnarvon Heritage Precinct, home to the Kimberley Steam Train, Lighthouse Keepers Cottage, Shearers Hall of Fame and the One Mile Jetty Interpretive Centre. The Precinct is an ideal spot for bird watching or a sunset picnic amongst the mangroves. For access to the museum, you can purchase a ticket from the refurbished railway carriage located next to the carpark on Annear Place. Open Tuesday - Sunday, 9am - 4pm.

CARNARVON SPACE & **TECHNOLOGY MUSEUM**

Visit Carnarvon's Space & Technology Museum to learn about the town's little-known role in NASA's manned space program and Australia's telecommunications history. The Museum is located at the OTC Satellite Earth Station and has various interactive displays and experiences including the Apollo (capsule) simulation, planetarium movies, NASA memorabilia, the space theatre and space shop. Open daily between 9am - 4pm, April to September and between 10am - 2pm, October to March.

GWOONWARDUMIA -GASCOYNE ABORIGINAL HERITAGE & CULTURAL CENTRE

Gwoonwardu Mia - Gascoyne Aboriginal Heritage & Cultural Centre is a multipurpose centre which celebrates the region's five Aboriginal language groups. Discover the Gascoyne region's Aboriginal history, art, heritage and culture through the Centre's permanent collection, exhibitions, Artist-in-residence program and ethnobotanical garden.

THE FOOD BOWL OF WESTERN AUSTRALIA

Carnaryon produces 80% of Western Australia's total fruit and vegetable crops. and much of its seafood with a thriving prawn, scallop, crab and fishing industry. A drive along the North and South River Roads, aptly known as "the Fruit Loop", will take you past working plantations and roadside stalls where you can purchase a wide range of fresh produce, preserves and tasty snacks including dried fruit and ice-creams - make sure to try a choc-coated banana! Between March and November, freshly caught seafood can be purchased directly from local outlets and cooked prawns and crabs can also be purchased to take away.

KITESURFING IN THE WARMER MONTHS

Carnarvon has become increasingly popular for kitesurfers, particularly in the warmer months between November and January. The warm winds at Pelican Point make it the perfect location to explore by board during the day, with time to chill out at the local pub in the evening. Another popular spot is Tombstones at Gnaraloo Bay (150km north of Carnarvon). Travel is via an unsealed road (4WD recommended).

PICTURESQUE SHORELINES

Travel a little out of town to discover quiet, secluded beaches. 40km south of Carnarvon you'll find Bush Bay and New Beach, perfect for a swim and picnic. For a truly exclusive experience, join Coral Coast Helicopter Services on their Golden Cliffs Heli-Snorkel tour to Cape Cuvier, accessible only by boat or helicopter.

KENNEDY RANGE AND HONEYCOMB GORGE

160km east of Carnarvon lies the mighty Kennedy Range National Park, home to a variety of scenic walk trails of varying difficulty and the iconic Honeycomb Gorge - a rock face covered with hexagonal holes carved out by wind and water spray from

a seasonal waterfall. The Range is 75km long and up to 25km wide, and is popular for photography, bush camping and hiking. 4WDs are required to explore the National Park, or you can join a guided coach tour.

MIND-BLOWING BLOWHOLES

Located just 75km north of Carnarvon, the Quobba Blowholes are a dramatic spectacle; watch as the ocean is forced through sea caves before shooting up through holes in the rock. Depending on the swell, the spray often reaches up to 20m high. Fresh water is not available at the Blowholes, so be sure to pack an adequate supply before leaving town. Make a day of it and pack a picnic and snorkel at the nearby aquarium.

SNORKELLING THE 'AQUARIUM'

Located 1km south of the Quobba Blowholes, Point Quobba is a pristine beach protected by a coral reef. This calm, coral filled lagoon is fondly known by locals as 'the Aquarium'. The area is popular for snorkelling, swimming, sun bathing, and picnics.

This coastline can be dangerous, so keep a wary eye on the tides and be careful of king waves.





NINGALOO COAST WORLD HERITAGE AREA

The Ningaloo Coast World Heritage Area covers more than 600,000 hectares and includes Red Bluff, Gnaraloo, the Ningaloo Marine Park (encompassing the Ningaloo Coastal Reserves and Ningaloo Reef), Cape Range National Park, the Bundeqi and Jurabi Coastal Parks and the Muiron Islands Management Area. Home to ground 300 species of coral and 500 species of fish, the Ningaloo Reef - one of the world's largest fringing reefs - is just a few metres from the shore in places and easily accessed by snorkellers. The magnificent gentle giants of the sea - whale sharks alongside manta rays, humpback whales, turtles, dolphins and an abundance of fish attract visitors from across the globe. The Ningaloo Coast and Exmouth Gulf are a designated 'Hope Spot', which are global locations considered critical to the health of the ocean. The concept was introduced in 2009 by marine science organisation Mission Blue, run by legendary oceanopgrapher Dr Sylvia Earle.

THE BIG 3: WHALE SHARKS. **HUMPBACK WHALES AND MANTA RAYS**

Whale sharks, manta rays and humpback whales are the marine 'Big 3', and Ningaloo is one of only a few places in the world where you can swim with all three from a single location - sometimes on the same day! Whale sharks are the world's biggest fish, growing up to 18m long, and cruising alongside one of these completely harmless giants is a bucket list experience. Ningaloo has the world's highest reliability rate of whale shark interactions, with tours departing from both Coral Bay and Exmouth between March and September (the season finishes slightly earlier in Coral Bay than in Exmouth). Check with a Visitor Centre or local operators for precise season dates. Humpback whales visit the Ningaloo Coast between June and November each year, on their annual migration along Western



Australia's coastline. Tourists can join a humpback whale interaction tour or whale watching tour from Coral Bay between July and October, and from Exmouth between August and October. Manta ray interaction tours depart from Coral Bay year-round, a manta ray 'hotspot' and one of the few places in the world lucky enough to have a resident manta ray population approximately 80 manta rays reside here. Manta rays are the largest of the ray family, growing to have a wing span of several metres wide and are harmless to humans (their tails have no barb). Coral Bay is one of the worldwide hubs for 'Project Manta', an identification and tracking program researching these majestic creatures.

HOW DO WHALE SHARK AND HUMPBACK WHALE TOURS WORK?

Whale shark and humpback whale interaction tours are full day experiences - you can expect to depart your accommodation at around 7am and return around 4pm or 5pm (courtesy coach transfers included to/from town). Both tours commence with safety briefings and a snorkel on the inner reef, whilst spotter planes locate the whale sharks or humpback whales (depending which tour you're on). Small groups are dropped into the water at suitable distances from the mega fauna, with a dive master as your guide to ensure you keep a safe distance, and tell you when you put your head into the water and start swimming! This 'drop' repeats several times throughout the day, with lunch and refreshments provided as part of the tour.



SWIM WITH A SEA TURTLE

Six of the world's seven species of sea turtle can be found in the waters of the Ningaloo Coast, with green, loggerhead, flatback and hawksbill turtles the most common. Sea turtles can be encountered year-round and are often snorkelled with on Ningaloo Reef's inner lagoon. Hatchlings may be sighted during turtle hatching season.

Please visit australiascoralcoast.com/see-do/marine-interactions/sea-turtles to read the "Turtle Watcher's Code of Conduct" to guide you on how to best experience breeding season without disturbing their activity.



TURTLE NESTING

The Coral Coast is home to major turtle breeding sites, where turtles come ashore to lay their eggs. These locations are Dirk Hartog Island in the Shark Bay World Heritage Area, the Ningaloo Coast (in particular, the Quobba Coastline north of Carnaryon, Maud's Landing in Coral Bay and Jurabi Coastal Reserve near Exmouth), the Muiron Islands and the Mackerel Islands. Turtles nest annually between November and March.

TURTLE HATCHING

Just 6 weeks after nesting, turtle hatching begins! Hatchlings can be seen venturing down the beaches and into the oceans. Exmouth's Jurabi Turtle Centre, located just south of Vlamingh Head Lighthouse, provides information and guided turtle nesting tours from December to January. Guided tours allow participants to watch turtles nesting or hatching on a night tour in Cape Range National Park, under the guidance of an experienced Park Ranger.

LEARN TO DIVE

Ningaloo Reef's calm waters are the ideal location for your first attempt at SCUBA diving, or to continue your diving education. Operators in Coral Bay and Exmouth are PADI certified, offering half or full day lessons. Ningaloo has a range of dive site types, including shore, night, wreck, deep, reef and cave dives.

THE REEF THROUGH GLASS

Explore the reef without getting wet! Daily glass bottom boat tours depart from Coral Bay and Exmouth, with guides explaining how special the Ningaloo Reef is. Learn about the Reef's ecosystem, ancient coral formations and how we can protect it, and watch marine life cruise around the shallow lagoon water. Some tour options include snorkelling opportunities and can be an hour, half day or full day in length.

CRUISE THE REEF

Sail the crystal-clear Ningaloo waters on board a sunset cruise, half or full day reef explorer, 'learn to sail' experience or multiday liveaboard cruise. Sailing tours are run from both Coral Bay and Exmouth.

Check sanctuary zones before fishing, or ask the nearest Visitor Centre for fishing guidelines in the Ningaloo Marine Park.



FANTASTIC FISHING

With a diverse range of game, sport, reef and fly fishing on offer, Ningaloo is recognised as one of the world's best fishing destinations. The waters surrounding Exmouth are home to over 40 different game fish, including all six Australian species of billfish. Fish from the shore, from a boat or cast a line from Exmouth's Learmonth Jetty. For beach fishing, try Point Maud in Coral Bay. Hire a boat or book a fishing charter from Carnarvon, Coral Bay or Exmouth, or try balloon fishing from Quobba Station and Red Bluff. Visit Exmouth in March for the annual GAMEX fishing competition.

SCENIC FLIGHTS OVER NINGALOO

Take to the air and view the contrasting landscapes and Ningaloo Reef seascapes, spotting humpback whales and whale sharks (in season), manta rays, turtles and dolphins from above. These unforgettable sights are possible from light aircraft scenic flights from Coral Bay and Exmouth.

SECLUDED SOUTHERN GATEWAY

Along the coastline north of Carnarvon you'll find some of Ningaloo's most remote coastal wilderness locations, from Point Quobba to Gnaraloo Bay. Located at the southern end of Ningaloo Reef, this scenic stretch of coastline is home to towering cliffs, beautiful beaches and plenty of wildlife. Camp, 4WD or visit for a day to enjoy great fishing, surfing, windsurfing, kitesurfing, snorkelling and wildlife encounters.

OUTBACK STATION STAYS

The Coral Coast is home to a number of Station Stays - working cattle or sheep farms where you can stay overnight. Many stations are found in the Ningaloo Coast World Heritage Area, such as Wooramel River Retreat, Quobba Station and Red Bluff, Warroora Station and Bullara Station. Stay in your caravan, pitch a tent, or occupy refurbished shearer's quarters with comfy beds. Some stations also have eco-tents and glamping options. From relaxing in artesian fed hot tubs to taking a hot shower under the stars, our stations stays guarantee a unique Coral Coast experience.







CORAL BAY

Coral Bay is a marine lover's paradise, with accommodation directly opposite the Ningaloo Reef and its calm bays. Aptly named Coral Bay due to the mesmerising coral gardens which lie mere metres from the pristine white sandy beach, this tiny, laidback seaside town is a must-visit destination for nature and wildlife lovers.

MESMERISING CORAL FORMATIONS

Many of the best coral formations are only accessible with the help of a snorkel, dive or kayaking tour operator. Marine life is plentiful and you're likely to encounter timid reef sharks, dugongs and turtles among the expansive coral gardens, as well as resident manta rays. You'll be impressed by the cabbage coral formations at Asho's Gap, which are 5m in diameter!

SNORKEL THE BAYS

Situated on the doorstep of Coral Bay's accommodation, Bill's Bay and Purdy Point are calm and protected swimming locations ideal for families. This is a sanctuary zone, where fishing is prohibited, meaning there is plenty to be seen while snorkelling. South of Purdy Point is the aptly named Paradise Beach, with white sand, crystal clear waters and a shallow drift snorkel trail.

SLEEP ON THE NINGALOO REEF

Explore the Ningaloo Reef in style aboard Sail Ningaloo's luxury catamaran. Go swimming, snorkelling and scuba diving along untouched coral gardens teeming with marine life. Extended/overnight tours depart from Coral Bay.

GAME FISHING FOR MAHI MAHI

Jump on board a fishing tour with Mahi Mahi - one of Coral Bay's expert fishing operators. Experience the excitement of sport fishing using top of the range quality tackle. Catch rates are impressive among the operators, meaning you're sure to have an action-packed fishing adventure!

4WD ADVENTURES

Coral Bay offers some exhilarating 4WD journeys to secluded coastlines and beautiful beaches. Head south to discover Five Fingers Reef, or North to Oyster Bridge, both are ideal locations for snorkelling the Ningaloo Reef just off the shore. If you're an experienced 4WDer adventure further North along the Cardabia Ningaloo Road up to the Cape Range National Park. Be sure to check tides when attempting to cross Yardie Creek along the beach.

SEASIDE DINING

Enjoy dining within walking distance of the beach - pick up breakfast from the bakery, enjoy a tasty meal at Fin's, try a delicious pizza at The Reef Restaurant, drink by the pool at Shades or try Bill's Bar; offering lunch and dinner in a modern setting with an alfresco area, beer garden and sports bar.





EXMOUTH

The northern gateway to the Ningaloo Coast World Heritage Area, Exmouth is the perfect base from which to explore the otherworldly landscapes of the Cape Range National Park and the underwater wonders of the Ningaloo Reef. Eternally sunny, Exmouth enjoys approximately 320 days of sunshine each year!

EXPLORE THE NINGALOO AQUARIUM AND DISCOVERY CENTRE

The Ningaloo Aquarium and Discovery Centre is located in the Ningaloo Centre, Exmouth's state of the art visitor, research, education and community hub. Learn about the region's unique environment and history in the three engaging interactive display areas showcasing the World Heritage-listed Ningaloo Reef, Cape Range National Park and Exmouth. The impressive 55,000 litre aquarium is one of Australia's largest live coral exhibits and is home to over 50 different species of animals native to the Ningaloo Reef. Enjoy seeing marine life and reptiles in their respective exhibits, ride the Red Bus, experience the Cyclone Room, discover the mysteries of a cave system, design and release your own digital fish and much more for all ages. Open daily.

GULF SIDE SWIMMING

Located on the Exmouth Gulf, Town beach and Gulf side swimming at Bundegi offer

an alternative to Ningaloo Reef swimming within the national park. These spots are ideal for morning walks and beachcombing, with local food trucks having you covered for a beach breakfast!

SPOT AN EMU

Emus are regularly seen along the Coral Coast, particularly in the towns of Denham and Exmouth, where you'll see them wandering around the streets. Chicks will hatch around August, accompanied by their protective fathers. Please do not feed or approach emus, and be sure to give them the right of way on streets and paths.

WATER PLAY AT THE **SPRAY PARK**

Located in Exmouth's town centre, the Water Spray Park is a fun place for children to play and learn about the amazing animals that call the Ningaloo coastline home. As well as being a great shaded place to cool off, each element of the Water Spray Park tells a story about the cultural or natural heritage values of the Ningaloo

JURABI TURTLE CENTRE

The outdoor Jurabi Turtle Centre is open yearround and shares information about the marine turtles found along the Ningaloo Coast. From December to March, guided Turtle Eco-Education Tours take visitors to search for nesting and hatching turtles in a safe and sustainable way.

SCENIC VIEW OF CHARLES KNIFE CANYON

21km south of Exmouth, the razor-backed ridges and multi-coloured gorges of Charles Knife Canyon are an otherworldly spectacle. Whilst the Canyon is stunning from a scenic lookout, it can be fully appreciated from a light aircraft flight which truly showcases the mesmerising heights and depths of the gorges. The Range above Charles Knife Canyon is 320m high above sea level - the same height as the Eiffel Tower!

SPECTACULAR SHOTHOLE CANYON

Witness the stunning Shothole Canyon and take in breathtaking views from the base of the Range whilst 4WDing. A marked walking trail allows you to get closer to the fossil laden layers of the sheer canyon walls - but be mindful to stay on existing walking trails. Alternatively, explore the gorge system and area's history with Ningaloo Safari Tours and Ningaloo Reef to Range Tours. The best time of day to visit the canyon is early morning or late afternoon.

DIVE EXMOUTH'S NAVY PIER

Just north of Exmouth's township, the Exmouth Navy Pier is one of Australia's top dive sites, and considered one of the best shore dives in the world. Around 200 species of marine life inhabit the water beneath the pier. Night dives are equally amazing and are offered to advanced divers when tides are conducive. Dives can only be undertaken with Dive Ningaloo, the sole licensed operators. The Pier is on US Military soil, so your passport is required for entry.

EXMOUTH FISHING

Whether your fishing preference is beach reef, game, sport, flats or fly, the Ningaloo region will deliver your needs. Enjoy a day out on the water with Blue Horizon Charters or try your luck solo - but be sure to check the recreational fishing restrictions, as fishing is strictly prohibited in several sanctuary zones, visit parks.dpaw. wa.gov.au/park/ningaloo for more. Feeling competitive? Don't miss out on WA's premier fishing tournament, GAMEX held in March.

VLAMINGH HEAD LIGHTHOUSE

Located a short drive from Exmouth, the historic Vlamingh Head Lighthouse is over 100 years old. The Vlamingh Head summit is accessible by 2WD vehicles, and offers a great vantage point to witness both sunrise and sunset. Don't forget to keep an eye out for migrating humpback whales between June and November! Vlamingh Head also houses the remains of a World War II radar and anti-aircraft post, as well as informative signage offering a range of information on the history of the North West Cape, the Ningaloo World Heritage Area and local industry and wildlife.

DIVE THE NORTHERN BAYS

There are a number of dive sites in the Lighthouse Bay area, offering a wide variety of diving opportunities including the fascinating SS Mildura shipwreck site. The Labyrinth has a turtle cleaning station, Gullivers is a manta ray cleaning station and Dibley's Drop-Off is an amazing deep dive location reaching 27m. Other popular sites in Lighthouse Bay include Blizzard Reef and Helga's Tunnels. Divers to these sites enjoy views of coral formations, schools of tropical and pelagic fish, reef sharks and turtles.

A DAY AT THE MUIRON ISLANDS

Situated just 9.8 nautical miles off the North West Cape, the waters surrounding these two uninhabited islands is teeming with marine life. Amazing corals, fish, manta rays and snorkelling opportunities make the Muiron's well worth a visit. With great coral bommies and protected reef, the Muiron's also offer world-class diving. Dive and snorkelling tours to the Muiron Islands operate from Exmouth.

CAPE RANGE NATIONAL PARK

Covering more than 50,000 hectares, the ancient Cape Range National Park features deep canyons and mesmerising gorges, with limestone ridges providing a dramatic contrast to the 50km of unspoilt Ningaloo Reef coastline. Wildlife such as emus, red kangaroos, dingoes, echidnas and a variety of birds and reptiles are regularly sighted. In winter, the park comes to life with an abundance of wildflowers and boasts over 630 species of native flora. The Sturt desert pea and green bird flower are highlights.

LUXURY GLAMPING AT SAL SALIS

Just metres from the water's edge, on a remote stretch of the World Heritage-listed Ningaloo Reef, lies Sal Salis, an exclusive eco-friendly beach safari camp with 16 spacious wilderness tents. Dine under the stars and spend long, wonder-filled days underwater cruising alongside manta rays, whale sharks, humpback whales and sparkling shoals of fish that call this remarkable place home. Enjoy guided activities including kayaking and gorge walks, or simply relax and soak up the pristine environment that surrounds you. Open from March to November annually.

NATIONAL PARK CAMPING

There are a number of camping bays available for a small fee, pre-booked online

via parkstay.dbca.wa.gov.au. Most sites are accessible by 2WD vehicles. There are limited facilities and no power, so be sure to pack drinking water and supplies.

TURTLES & BIRDS OF MANGROVE BAY

Mangrove Bay is a must-see for bird enthusiasts. A variety of birds roost in the mud-flat lagoon at high tide and many feed on small fish and other marine life. View from a bird hide lodged among the mangroves – the most popular viewing times are dawn and dusk, with plenty of activity from mid-morning to lunch. It's also a great snorkel spot, especially to see turtles up close!

MILYERING DISCOVERY CENTRE

The Milyering Discovery Centre is located just inside Cape Range National Park and features informative displays and videos about the wonders of the Ningaloo Coast World Heritage Area. Check up on tide conditions with the Milyering Discovery Centre before snorkelling Turquoise Bay or 4WDing across Yardie Creek.

FAMILY FRIENDLY BEACHES

Located near the Milyering Discovery
Centre, Lakeside offers some of the best
snorkelling in the Ningaloo Marine Park
and is ideal for families. The Lakeside
Sanctuary Zone markers are situated
around 500m south of the parking area.
South of Lakeside, Sandy Bay's wide stretch
of shallow, clear waters are great for
children and a favourite with kite surfers
during summer. Osprey Bay is a top spot
for turtle snorkelling, with camp sites and
picnic facilities available.

Cape Range National Park is the northern gateway to Australia's Coral Coast.

P CHARLES KNIFE CANYON

P CHARLES KNIFE CANYON



DRIFT SNORKEL AT TURQUOISE BAY

Turquoise Bay was named the #1 beach in the South Pacific and #3 in the world in Trip Advisor's 2022 Travellers' Choice Awards - and it's not hard to see why! The white, sandy beach gives way to turquoise waters and coral reef gardens just metres from the shore. The beach is ideal to sit back, relax and soak up the beautiful surrounds in the sunshine, splash in the shallows, or enter the water at the southern end of the beach and let the current take you over the reef for a fantastic snorkelling experience. This drift snorkel is not recommended for weak swimmers, and fins are recommended to help you exit the water. Please ensure you have obtained tide information from Milyering Discovery Centre before entering the drift snorkel. Go on your own, or join a guided snorkelling tour.

OYSTER STACKS SNORKELLING

This snorkel site offers great views of marine life, but only at high tide. Be careful when entering the water as the oyster shells and rocks can be sharp. It is best to enter the water at the end of the track and then snorkel north or south. Check with the Milyering Discovery Centre for tide times.



Currents can be strong at Turquoise Bay; be sure to follow safe snorkelling guidelines and to exit the water well before the northern point of the beach or the sandbar.

HIKE AND CAVE THE CAPE RANGE

Hike a number of walking trails or explore hidden caves in the Cape Range National Park on tour with Trek Ningaloo. Most caves are well hidden, can only be found with the help of a local, experienced guide and are home to local wildlife. Check at the Ningaloo Centre for ways to explore the caves.

GET GORGE-OUS AT MANDU MANDU

Mandu Mandu Gorge has a fantastic 3km loop walking trail, which follows the rim of Mandu Mandu Gorge before descending into the gorge itself. Mandu is the third main layer of limestone and is the most easily visible layer in the National Park. This trail is steep in sections, but offers beautiful panoramic views of the stunning rugged landscape. Start your hike early in the day and keep your eyes peeled for the resident population of rare black-footed rock wallabies on the gorge walls.

BOATING ALONG YARDIE CREEK

Venture through the rugged landscapes of Cape Range National Park to find Yardie Creek, located at the southern end of the park. This rust-red gorge is home to an assortment of wildlife, including the rare black-footed rock wallaby. Explore the gorge along a walk trail, or sit back to enjoy the view from the comfort of a Yardie Creek boat tour.



MACKERELISLANDS &KARIJINI NATIONAL PARK

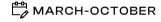
For those looking to extend their Ningaloo trip, the nearby Mackerel Islands and Karijini National Park would be fantastic additions to the itinerary, with both locations accessible via Exmouth.

The Mackerel Islands offer a different underwater experience to the Ningaloo Reef, whilst Karijini offers spectacular gorge landscapes. The best time to visit both is March to October, however the quieter months provide some amazing nature experiences, especially turtle hatchlings at the Mackerel Islands.



EXPLORING NINGALOO

(\) STAY FOR 3-4 DAYS



DAY 1

PERTH TO EXMOUTH (2 HOUR FLIGHT)

Flight: When booking flights, arrange to hire a car with AVIS. Depart Perth for Learmonth Airport with Qantas. Collect your hire car and drive north to Exmouth town.

On the drive into town, consider stopping at Charles Knife Gorge and Shothole Canyon - you won't fully appreciate the size of this mountain range until you're on top or driving through it.

Depending on your arrival time, visit the Ningaloo Aquarium and Discovery Centre to learn about the town's history, Cape Range National Park and the Ningaloo Reef (see some of its marine life!).

Book yourself in for a sunset sailing cruise. Or if you want to experience life out on the ocean and immerse yourself in the reef we recommend joining one of the liveaboard tours departing Coral Bay and Exmouth.

Overnight: Exmouth

DAY 2

EXPLORE EXMOUTH

With a full day in Exmouth, there are just too many things to see, do and experience - but here are a few of our favourite full-day tours:

- Whale shark swim (March to July)
- · Humpback whale swim (August to October)
- · Turtle & Reef snorkel (September to March)
- Dive the Marine Park either the Navy Pier or Lighthouse Bay
- · Buggy and Reef snorkel
- Single day or multi-day hikes with Trek Ningaloo
- · Kayak and Reef snorkel

Fancy going a little slower? Our top picks for half-day tours include boating Yardie Creek, drift snorkelling Turquoise Bay or kayaking the Bundegi Sanctuary Zone. Need a sunset with a view - head up to Vlamingh Head Lighthouse.

Enjoy your dinner and drinks at one of Exmouth's many restaurants - ranging from a casual burger to a freshly caught seafood platter.

Overnight: Exmouth

DAY 3

EXPLORE CORAL BAY

Head south to Coral Bay where you can continue to observe and admire the stunning beaches and coastline and explore more of the Ningaloo Reef. Some of our favourite activities are:

- · Manta Ray swim (year-round)
- Glass Bottom Boat Tour (year-round)

Return to Exmouth for dinner at Froth Craft Brewery to get a taste of why Western Australians love craft beers and finish the night off with a sweet treat from Sweet Ningaloo.

Overnight: Exmouth

DAY 4

EXMOUTH TO PERTH (2 HOUR FLIGHT)

Wake up early and have your breakfast at one of the local cafes or restaurants.

Tempted by one last snorkel? Drive out to the Cape Range National Park for one last dip at any of the incredible beaches with note-worthy snorkelling at Oyster Stacks and Lake Side.

Or for the thrill seekers who want to witness the National Park and Ningaloo Reef from above, Ningaloo Aviation or Birds Eye View have got you covered.

Flight: Depart Exmouth/Learmonth airport for Perth.

ITINERARY

CARNARVON'S OUTBACK COAST

(\) STAY FOR 3-4 DAYS

[™] MARCH-OCTOBER

DAY 1

PERTH TO CARNARVON

Take an early flight to Carnaryon from Perth with Regional Express Airlines, who depart Perth for Carnarvon twice a day from Terminal 2 at Perth Airport. Flight time is approximately 2 hours. Pick up your hire car to get the most out of your time in Carnarvon and to fully explore the surrounding areas. Budget and Avis have offices at the Carnarvon Airport.

Upon arrival in the lovely sub-tropical seaside town of Carnarvon, ease into the relaxed pace of life by taking a walk along The Fascine – a palm-tree fringed walkway along the waterfront and enjoy a drink & bite to eat at one of the bakeries or waterfront hotels along the way.

Check out the weekend markets, on every Saturday morning from late May to early October, in front of the Visitor Centre.

The Gascoyne region is rich in Aboriginal culture. Visit Gwoonwardu Mia Cultural **Centre** and learn all about the early history of Carnarvon and have a bite to eat at the Sunset's café. Join an engaging and informative cultural tour with Wooramulla Eco Cultural Journeys.

After lunch, visit Carnarvon's Space & Technology Museum, where you will learn all about Carnarvon's role in NASA's Apollo Moon landings and early Space programs.

Overnight: Carnarvon

DAY 2:

EXPLORE CARNARVON AND SURROUNDS

Get up early and spend a day exploring Carnarvon's surrounds, with many choices of things to see, do and experience.

Pick up the Fruit Loop Drive Trail guide at the Carnarvon Visitor Centre and treat yourself to locally grown local produce or caught seafood, including the famous chocolate-coated bananas for breakfast.

Head south to Carnarvon's Heritage Precinct and just a few minutes' drive



south of the Heritage Precinct is the main town beach - Pelican Point. This is a favourite amongst the locals for fishing and swimming. Continue 40km south of Carnarvon and discover Bush Bay and New Beach, perfect for a swim and picnic.

Keep heading south of Carnarvon and an hour drive will bring you to Wooramel River Retreat, a unique station stay campground nestled under the majestic gum trees on the bank of the Wooramel River. Relax in the naturally heated therapeutic artesian bore baths from the Birdrong aguifer; enjoy the space; abundant birds and wildlife; private camp fires; amazing night skies and the friendly outback atmosphere. The station is 120 kms south of Carnarvon, 2 kms off the North West Coastal Highway.

Overnight: Wooramel River Retreat

DAY 3:

EXPLORE THE CARNARVON COASTLINE

Head back up to Carnarvon and pass through heading towards the Carnarvon Coastline. At the coastline's edge, roughly 75kms North of Carnarvon, you will be welcomed by the Blow Holes, and the memorable 'King Waves Kill' sign.

Just south of the Blow Holes is 'the Aquarium', a popular swimming and snorkelling lagoon. Enjoy your very own rock pool, choose to take a dip, explore the surrounding area on foot or sit back and relax on the beach.

The drive to Quobba Point and the famous Blowholes is around 75kms north of Carnarvon. Quobba Station has its own shell beach which is great for beachcombing and finding mostly Cowry shells.

If you're having too much fun, stay another night, recommended to camp at Quobba Station or Red Bluff, or depart from Carnarvon on the afternoon flight.



Discover Western Australia's beautiful southern gateway to the Ningaloo World Heritage Area, Carnarvon.



EXPERIENCE THE BEST OF

CORAL BAY

Chral Breeze **Sailing Snorkel Cruises**

Experience the magic of the Ningaloo Reef on-board our sailing catamaran the Coral Breeze. Relax on deck as you glide through turquoise waters, then dive in to discover healthy coral gardens teeming with marine life, including turtles, reef sharks, octopus, and an array of colorful fish.

Choose from half-day, full-day, or afternoon snorkel cruises - there's a perfect adventure for everyone. Prefer to stay dry? Sunset sailing tours offer a serene alternative. Bring your own drinks and savor a delicious grazing platter as the sun dips below the horizon.

Whether you're seeking excitement or tranquility, the Coral Breeze promises an unforgettable escape.



Quad Treks

Join us on this unique ATV adventure which is not to be missed!!

Beaches, bush tracks, abundant wildlife and picture perfect sunsets all make this an exciting way to discover the spectacular and isolated coastline of Coral Bay. Join our friendly guides to see turtles feeding at Turtle Cliffs, wildlife spotting. and enjoy snorkelling at the pristine Five Fingers Reef.

> Experience the beauty of our unique coastline, all with you at the controls of our modern two-seater quad bikes.





Ningaloo Reef Whale Sharks

NINGALOO REEF

Embark on an unforgettable adventure with Ningaloo Reef Whale Sharks and snorkel alongside the ocean's largest fish. Our Whale Shark Adventure Tour offers the thrill of swimming with these gentle giants, complemented by vibrant coral reef exploration and often includes sightings of turtles, manta rays, and more.

If you're in town a bit later in the season, join us for our Humpback Whale Adventure Tour, where you'll have the chance to swim with these majestic marine mammals up close, plus manta rays, turtles, sharks & more. With Ningaloo Reef Whale Sharks, every moment is extraordinary.



Coastal Adventure Tours

Shop 12 Coral Bay Arcade, Robinson St, Coral Bay 6701 PH: +61 8 9948 5190 info@catours.com.au coralbaytours.com.au







NINGALOO CoalBay













Stay, Swim, Snorkel, Dine, Relax

We've got everything covered for your unforgettable Ningaloo Reef experience

Bayview Self-contained & Budget Accommodation Powered & Unpowered Sites | Backpackers | Bill's Bar Manta Ray & Glass Bottom Boat Tours | Arcade

> ningaloocoralbay.com Bookings (618) 9385 6655 reservations@ningaloocoralbav.com



Bayview (61 8) 9942 5932 | Backpackers (61 8) 9948 5100 Bill's Bar (61 8) 9948 5156 | Boats 0498 962 867

#closer2ningaloo 🚹 📵 🔯







Swim with Western Australia's Big 5: Humpback Whales, Whale Sharks, Manta Rays, Tiger Sharks & Turtles



Discover the wonders of Ningaloo Reef with our passionate and knowledgeable team. Choose from three unique tours, each offering the chance to explore stunning coral snorkelling sites and encounter incredible marine megafauna. Swim alongside gentle whale sharks or humpback whales, or watch playful dolphins, dugongs, and more from the boat.

Our small group tours are designed to inspire, educate, and leave only ripples behind. Learn about the unique ecosystem of Ningaloo Reef and its incredible wildlife while supporting our commitment to sustainability and conservation, through active research.

Lunch, snorkelling equipment and professional photos are included. Book now for an unforgettable adventure!

Our Trip Advisor reviews speak for themselves.

(08) 9467 7968

☐ info@ningaloomarineinteractions.com.au

ningaloomarineinteractions.com.au











Enjoy spacious and scenic campsites, relax in the naturally heated geothermal baths, and indulge in delicious meals at the onsite café. Perfect for stargazing and outdoor adventures, this serene station getaway invites you to unwind and connect with the beauty of outback Western Australia.



Warroota



Warroora offers the ultimate outback experience...

Variety of self-contained accommodation Homestead campground Ocean view villa Ningaloo Reef 60km south of Coral Bay 2WD/4WD access Fishing, snorkelling, and surfing



Book online today at warroora.com



Coral Coast Tourist Park

The only park right in town

Fishing, beaches and just walking distance from the town centre, the most convenient location to stay when visiting Carnarvon and surrounds has to be Coral Coast Tourist Park.

Choose from our range of accommodation self contained park homes, cabins or an ensuite or powered/unpowered site with annex pad. Free WIFI and pet friendly.



Tel: +61 8 9941 1438

coralcoasttouristpark.com.au





RAC Exmouth Cape Holiday Park

3 Truscott Crescent, Exmouth • Ph: (08) 9949 1101 • Freecall: 1800 871 570

www.racparksandresorts.com.au

Newly redeveloped and just 1.4km from Exmouth town and 1.8km from the beach, our holiday park is the perfect place to base yourself from. Choose from self-contained cabins, studio rooms, dorms, ensuite sites and pet friendly powered and unpowered sites. Enjoy two swimming pools, free Wi-Fi and new entertainment precinct with camp kitchen, rec room, pool and outdoor BBQ's. Snorkel equipment available for hire at reception, just ask one of our friendly staff.







Bullara Station Stay

Situated within easy driving to the stunning Ningaloo Reef (65km north of Coral Bay & 86km south of Exmouth), Bullara Station offers all types of accommodation from powered campsites, self contained cottages & luxury safari tents. Café open daily with barista quality coffee & famous homemade scones. Caravans/big rigs/pets all welcome.






The all in one holiday. Accommodation. Sumptuous meals. Activities.

Our live-aboard sailing tours allow exclusive, affordable luxury.

Sail Ningaloo offers sailing, of 10 guests in comfortable and spacious cabins ensures your experience will be personalised and unique.

Experience the extraordinary Ningaloo Reef like never before. 3, 5 & 8 night tours depart regularly



Freecall: 1800 197 194 ☐ res@sailningaloo.com.au sailningaloo.com.au









The most adventurous way to explore the World Heritage Ningaloo Marine Park is with Coral Coast Tours located in Coral Bay.

We offer self-drive guided Jet Ski & Dune Buggy 4x4 tours daily. Breathtaking coastal views, a variety of marine and wildlife can be sighted on either tour. Both experiences offer a snorkelling option.

Our dune buggy tours take you over sand dunes, along beach tracks to Turtle Cliffs, where there is the chance to view turtles feeding in shallow waters. Sunsets on the buggies are always a favourite! Two-seater and four-seater family buggies available. Jet ski tours offer an exhilarating ride along the coast, with option to snorkel on the outer reef.

Pre-bookings are recommended. Contact us direct for a discounted combo deal.

Shop 11 Coral Bay Shopping Arcade, Coral Bay













Join our award-winning team for a day of adventure and discovery ...

Explore the aquatic wonderland of Ningaloo Reef from March to October with Three Islands Whale Shark Dive. Snorkel alongside whale sharks, swim with humpback whales, snorkel the reef and spot seasonal marine life such as turtles, dugongs, dolphins, manta rays, orca and much more on this fun, safe and informative trip of a lifetime. The friendly, professional staff at Three Islands offer an exceptional level of service while delivering an experience that you will treasure forever. Tours are all inclusive; snorkel equipment, professional photographer, meals and refreshments, exclusive spotter plane and safety tender.







Tel: 1800 138 501 • (08) 9949 1994 info@whalesharkdive.com • whalesharkdive.com








1-7 Lefroy Street, Exmouth **(**08) 9949 4949 ☑ ningaloo.lodge@bigpond.com ningaloolodge.com.au

Walking distance to breweries, cafes and restaurants.











Forage native bushfoods and medicine plants, kayak through the Shark Bay World Heritage Area, learn to play didgeridoo around a campfire and discover the stunning artworks of the Yamaji artists.





Superbly located steps away from the turquoise waters of **Coral Bay**

We have fantastic accommodation options with Ocean View Caravan and Pioneer Caravan and Camping sites. Our deluxe, modern, self-contained accommodation includes studios, family, one and two-bedroom options, and a stunning penthouse with sweeping views across Coral Bay.

Great facilities include campers kitchens, alfresco BBQ, playground, boat parking, Shopping Village with supermarket, souvenir shop, cafe, tour offices. Book online or call us today!

Lot 13, Robinson Street, Coral Bay **८** (08) 9942 5933 ☑ bookings@peoplespark.com.au peoplesparkcoralbay.com.au





MACKEREL ISLANDS

A Marine Life & Ocean Lovers Paradise

Escape to the Mackerel Islands, where vibrant fringing reefs and world-class marine encounters await. Snorkel among colourful fish, swim with manta-rays, and spot dolphins, whales, and nesting sea turtles. Cast a line in the Pilbara's richest waters or simply unwind in tranquil isolation. As the sun sets, enjoy stargazing beneath a sky full of stars. Stay in comfortable, air-conditioned beachfront cabins with ocean views, featuring a kitchen, BBQ, and lounge area. Access is easy via ferry, your own boat (with moorings and secure parking available), or elevate your journey with a scenic flight over Ningaloo Reef from Exmouth. Disconnect, explore, and recharge in this slice of barefoot paradise.

Thevenard Island, WA 6711 • Tel: +61 8 9184 6444 Email: bookings@mackerelislands.com.au • www.mackerelislands.com.au







DIVE NINGALOO







Dive Ningaloo provides unique adventure scuba diving experiences for passionate divers! We are a well-established eco-tourism operator with 20 years of experience diving on the Ningaloo coast.

We offer a variety of tours, including having the exclusive licence to dive the Exmouth Navy Pier voted top ten shore dive in the world!

Join our day tours to the Magical Muiron Islands and the World Heritage Ningaloo Reef and experience the world class diving that the Ningaloo boasts. If you're not already certified, jump on our learn to Scuba Dive PADI courses or snorkel adventure tours!

C 0456 702 437 ☑ info@diveningaloo.com.au diveningaloo.com.au





Your unforgettable adventure awaits


Join us on a one-day hike or multi-day trek into the very heart of Cape Range National Park & the UNESCO World Heritage-listed Ningaloo Coast as we lead you on a journey that spans millennia.

We provide a unique opportunity to immerse yourself within this ecologically diverse landscape - a wild and wonderful part of Western Australia where the arid zone touches the Indian Ocean, where range meets reef.

\$ 0422 570 043 ☐ ian@trekningaloo.com.au















Hospitality Carnaryon, SureStay Collection by Best Western

"We ARE Hospitality!" Let us look after you with FREE continental breakfast too!

The Hospitality Carnarvon team look forward to welcoming you to affordable, spacious air-conditioned comfort and invite you to enjoy their generous country hospitality and the host of facilities on offer.

- · Well-appointed motel, queen and king executive rooms and family motel rooms
- Daily housekeeping service Mini-Bar & fridge Guest toiletries
- Free tea, coffee and biscuits Pool & BBO area Room service
- · Complimentary continental breakfast daily (including freshly baked pancakes)
- Sails Restaurant (showcasing local produce) with bonus alfresco dining area - open daily for breakfast and dinner
- Free Wi-Fi
 Free guest laundry
 Foxtel (including sport)
- · Convenient central town location on the banks of the Gascoyne River



6 West Street, Carnarvon (08) 9941 1600

BOOK DIRECT AND SAVE!



Holiday in WA

When you holiday in WA, book with Sustainable Tourism Accredited Businesses and you'll get a quality assured operator wherever you go.

From hotels and guided tours to shops and services, you can expect quality, reliability and great customer service.

To book your holiday with Sustainable **Tourism Accredited Businesses, visit**

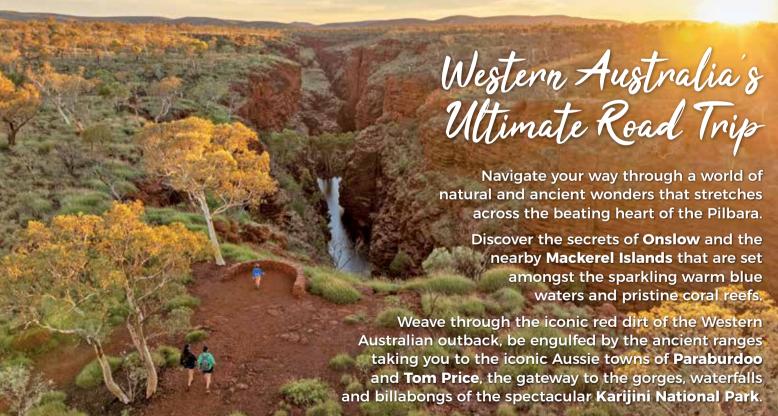
www.holidayinwa.com.au












For more information: Tom Price Visitor Centre P: (08) 9188 5488 E: info@visitashburton.au W: visitashburton.au







Gwoonwardu Mia

Gascoyne Aboriginal Heritage and Cultural Centre

Gwoonwardu Mia is a multipurpose centre that celebrates the culture and country of the five Aboriginal language groups of the Gascoyne Region; Yinggarda, Bayungu, Malgana, Thadgari and Thalanyji. The centre features a multi-award winning interpretive centre, Buriganyja Wanggaya - Old People Talking - listen, learn and respect. You'll explore many themes ranging from stories of the land to the ancient and continuing culture of the region, through to station stories and tales from Carnarvon town. Explore exhibits like the Sky Dome, which showcases a timelapse video of a starry sky, with commentary about the ancient art of stargazing for the Aboriginal community. Learn more about the incredible giant, burrowing bees and marvel at the range of artefacts and objects on display. Listen to Uniouchable Stories of the Gascoyne from local elders, discover the state-of-the-art touch table, browse the gallery shop and have a bite to eat.



CAFE GALLERY SHOP INTERPRETIVE CENTRE ART GALLERY VENUE HIRE ETHNOBOTANICAL GARDEN



WWW.GAHCC.COM.AU

146 Robinson Street, Carnarvon, Western Australia Gwoonwardumia@museum.wa.gov.au | (08) 9941 1989 @GwoonwarduMia #GwoonwarduMia



Explore WA's Coral Coast

with RAC's Parks & Resorts

Relax or adventure your way around the breathtaking Coral Coast with RAC's holiday Parks & Resorts in Exmouth, Monkey Mia and Cervantes. Whether you enjoy caravan and camping or modern self-contained cabins is more your style, we've got you covered. Plus, we have pet-friendly sites available.

Book your next holiday with us

RAC members enjoy exclusive rates RAC Cable Beach Holiday Park

RAC Exmouth Cape Holiday Park

Ningaloo Reef Resort*

RAC Monkey Mia Dolphin Resort

RAC Cervantes Holiday Park

Perth (

RAC Busselton Holiday Park RAC Margaret River Nature Park

RAC Karri Valley Resort RAC Esperance Holiday Park

Call 1800 871 570 or visit racparksandresorts.com.au

*Ningaloo Reef Resort is currently closed as part of an exciting new development.

Terms and conditions apply: RAC member discount not applicable on already discounted rates. Discounts available on direct bookings onlymade online or via phone. For more information visit our website.



For the better